# Cruising the Western Caribbean



- Dave & Sherry McCampbell
- Experience
  - In W Carib 96-97,
     01-02, 07-08
  - 3 trips around Carib-Sherry first in 74 'old days
- At svsoggypaws.com
  - This presentation
  - □ Detailed log & pics



## Overview

- 1 Preparation
   Boat thoughts
   Security
   Equipment
- 2 Places
   Getting there
   Where we went
   Resources

# 1 Preparation



- Boat Info
- Security
- Electric
- Plumbing
- Navigation/Comms
- Rig/Deck
- Engine/Systems

## Prep – The Boat





- Length 40-45'
- Draft 5' to 6'
- Fuel/Water-100 gals
- Protected prop
- Full cockpit sun/rain protection
- Great ventilation, AC
- Roller furling headsails

# Our Boat

- CSY 44 Walkthru
- 🗆 1980, 5.2' draft
- Fuel/water-160 gals ea
- Protected prop
- Hard dodger and extension
- 7 hatches, 15 portsTwo Profurls



# Prep – Security 1





- Theft BIG problem
- Prime target is dinghy
- 10-15 HP outboard motors easy to sell
- Lock it or lose it
- Prevent dinghy theft
  - High lift dinghy davits
  - Abus outboard/dinghy locks
  - □ Chain better than wire

## Prep – Security 2





#### Personal defense

- Pepper/Bear sprays
- Tasers/handcuffs
- Flaregun/.38 insert

#### Boat defense

- Always lock up boat when away
- Lexan hatchboards
- Consider hatch bars
- Lock eqpt on deck
- Motion/pressure alarms

# Prep – Electric 1





### Calder says 75% of maint/repair time

- Lightning
  - Biggest danger
  - Ground mast
  - Use Faraday cagesoven/microwave
  - Static shielding bags
  - Electronic disconnects

## Prep - Electric 2



#### Batteries

- Lots of battery problems
- Expensive to buy/import in W Carib
- □ Start w/ strong/new
- Separate marine start battery
- Solid charging system
- SPaws House 700ah, L16 LA Rolls CH 375M

## Prep – Electric 3

- Typical battery life:
- Starting: 2-4 years
- Golf cart: 2-4 years
- L-16: 4-8 years
- Rolls 4000: 4-10 yrs
- AGM D cycle: 4-6 yrs
- Gell D cycle: 2-5 yrs

- Research carefully -LA vs AGM vs Gel
- Source fm several
   Inet battery websites
- Heat is a killer
- AGM/Gell have less cycle life than LA
- Must equalize and water LA

## Prep - Electric 4





#### Alternate energy

- □ At anchor 90% of time
- Don't charge batts with main engine
- Solar vs Wind vs Gen
- Solar
  - Shading a killer
  - MPPT regulator-+25%
  - Tilt fore and aft-+25%
- SPaws uses Solar and Honda gas generator

## Prep – Plumbing 1





#### Fresh water

- Need good rain collection system
- Lots of FW filters
  - Drinking-SeaGull IV
  - Under deck fills
  - Btwn tanks and pressure pump
- Multiple FW tanks
- Convenient manifold

# Prep – Plumbing 2





#### Watermakers

- Two pers use 5-10 gpd FW
- □ 5-40 gph wmaker \$4-12K
- Many choices, research carefully
- □ DIY unit for \$2 K
  - Produces 42 GPH
  - Diesel or AC driven
  - See svsoggypaws.com

# Prep – Plumbing 3





### Commodes

- Reliable units you can repair X 2
- Carry all overhaul parts
- SPaws uses Raritan PH2
- Brown Discharge
  - Most marinas require holding tank
  - Raritan Lectra San good option





### VHF radios

- Need min three units
- One at helm, one at nav station, one HHeld
- HHeld for dinghy use, not cockpit option
- Two antennas-one at mast head, one aft
- Gam 6 db best rated
- Weax alert and DSC






### HF radio


- 100-150 watts out; digital, ham & SSB capable
- Auto tuner-mounted within
   ~6' of antenna
- Antenna-insulated backstay, SW ground plane, GTO-15 w/ 2" spacing
- Lightning disconnects
- External speaker mountable in cockpit w/ velcro






FFinder vs Digital DS

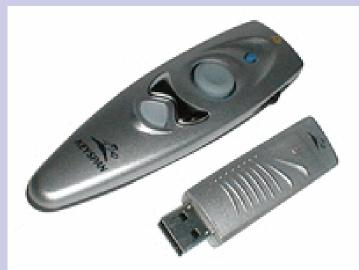
- FF much more info for similar cost
- Phones
  - Open GSM cell phone
  - US/CA/SA freqs-850/1900
  - □ Buy country SIM cards
  - □ Skype cheap option
- Wifi Internet
  - Available everywhere
  - External antennas
  - Options- See SPaws website - Electronics





- Guide books
  - Better than paper charts
  - NW Calder/Rausher/ Pavlavis
  - SW Stone-Hayes/Zydler/ Bauhaus
- Lonely Planets
  - Best inland travel info
  - Download chapters as
     PDF, planning chapt free
- SSCA Bulletins and cruiser websites
  - Download for future reference underway

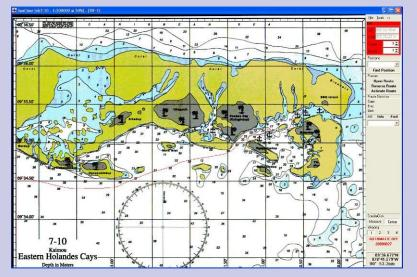


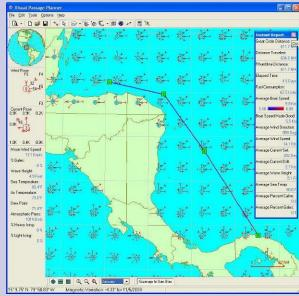


Computer Navigation

Better than chart plotter

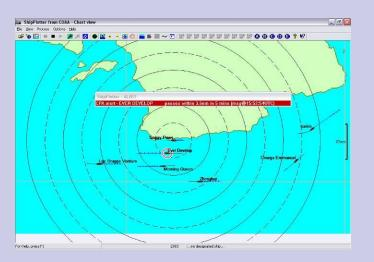
- External 12v monitor on swing arm, use inside or out
- Multitasking advantage
- Port hub allows use of multiple nav programs
- See notes, sketch charts, web info underway w/ wireless mouse

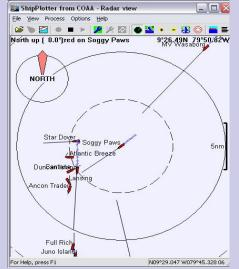




#### Software charting

- Can't use Vector/Raster charts in Belize, San Blas
- Sea Clear and Fugawi do scanned chartlets
- □ SPaws uses all above
- Visual Passage Planner
  - Great route planning software w/ pilot charts imbedded
  - Gives detailed monthly route wind/seas forecast





AIS

- VHF based text and graphic big ship info
- Greatly enhances ability to avoid ships
- □ Up to 40 mile range
- □ Close CPA alert
- SPaws system
  - Smart Radio receiver
  - □ VHF splitter
  - ShipPlotter software





#### Portable GPS

- Garmin 76 Map-better than fixed mount
- World base map, all Americas nav aids/ roads, tides
- Store below for theft protection
- Take it for abandon ship or inland travel
- Weather station
  - Max wind speed/temp, recording baro, etc





- Standing rigging
   Any SS wire/SS over 15 years suspect
  - Use Loos tension gage to tune own rig
- Running rigging
   UV cuts line life 50%
  - Cover sheets and use sacrificial halyards when in port for more than couple of weeks
  - Canadian line <\$</p>





### Sails

- Light air-yes, storm-no
- Maximize UV protection

### Mast climbing

- Use windlass with halyard rope clutch
- Safety-slide rolling hitch up and down adjacent tensioned halyard





### Dinghy


- It is your car
- RIB has speed, stability, dry ride
- □ High strong davits
- Bimini & sun cover
- 2 outboards-5/15 HP
- DIY outboard repair and maintenance
- SPaws-10.5' AB Lite w/ Tohatsu/Nissan motors






#### Anchoring


- Research anchors & anchoring carefully
- Learn how to anchor
- Single big bow anchor
   w/ ~200' HT chain best
- Power windlass on solid Fglas base
- Pressure SW deck wash down system
- SPaws carries Delta
   88 & 55, Fortress 55 &
   37, Danforth 35 HT





Self steering Research carefully Need 2 reliable units Autopilot vs wind vane Can you repair it? Even the best break SPaws has Monitor & 3 CPTs Look at CPT autopilot □ New CPT, Inc owners Inexpensive-new or used Reliable & repairable onbd CPT repair on SPaws website





### Maintenance/Repair

- Must know how to maintain/repair your onboard systems
- Read eqpt manuals,
   Calder books, take
   classes, practice
- Onbd tools/spares inventory critical
- Cleanliness, neatness, preservation important





### Main engine

- Learn basic diesel mechanics for your engine
- Keep neat clean engineno corrosion
- Amsoil extended oil change option
- Weatherhead DIY LP oil fittings/hoses
- □ Gates Green Stripe belts
- DIY dual Racor fuel filters w/ vacuum gage





#### Alternators

- Common failure item
- Cause-open charging wire, loose belt heat
- Easy, DIY repair w/ common onbd tools
- Repair parts include diodes, brushes, bushings, bearings
- Good description -Calder's Mech/Elec Manual





### Refrig system

- Expensive system and huge elec user
- Sealed vs reciprocal compressor systems
- □ Lightning issue
- Tools and spares
- Frigiboat 12 v system
- SPaws DIY 12 v system on website
- Calder Refrig book for DIY repair info






 Air Conditioning
 Need in marinas, bugs
 Window unit entirely adequate, inexpensive
 Install in companionway

#### Propane system

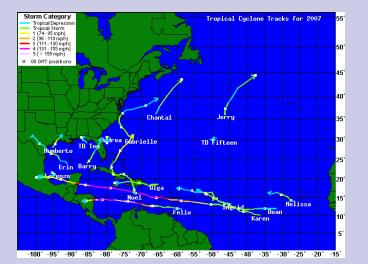
- Best fuel for stove, grill, fresh water heater
- Zero leak tolerance, check hoses and fittings
   Get fume/bilge/fire alarm
   Panama valve adapter

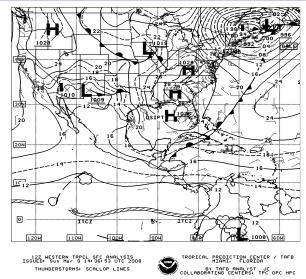
## 2 Getting There



Weax considerations
Gulf Stream tactics
Where to clear in/out
Routes & distances

### **Getting There - Weather**



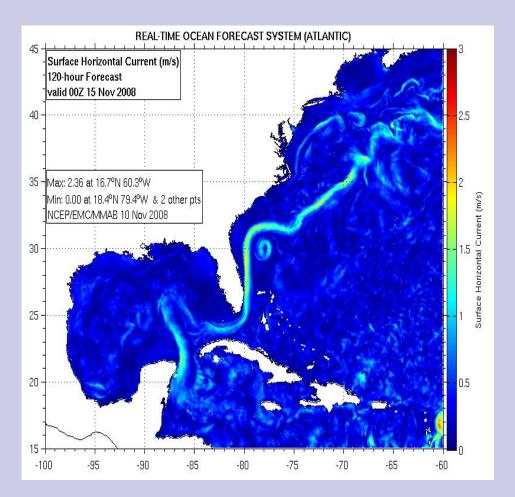


- Summer/Fall-Hurricane Season
  - Don't go early or late in season
  - Hurricane holes-Isla M, Rio Dulce, Roatan
- Winter-Cold Fronts
  - Wind clocks from East to S then strong W-N

Need secure harbor

Spring-Good Weather
 Go S in weax window

## Getting There - Weather



#### Gulfstream Tactics

- Options to cross loop north of W tip Cuba
- Avoid squeeze zones at Yucatan, Fla Keys, Miami
- Hug close to W tip Cuba
- Avoid strong wind >20 kts against current

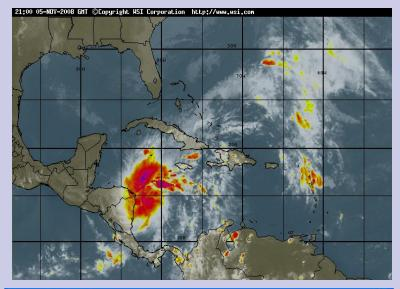
## **Getting There - Weather**

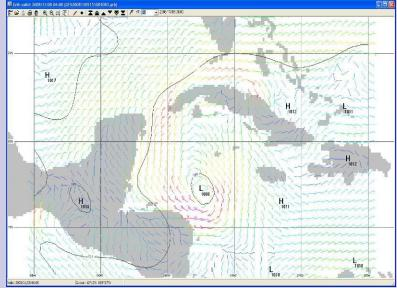


### Rainy Season

- June-Nov most areas
- Lightning and squall danger
- Need good anchorage
- Inland travel planning issue
- Diving water clarity reduced

## Getting There - Weather





Multiple sources □ Internet Infrared loop pics □ HF radio Satellite pics Grib files Faxes/forecasts □ HF voice Nets Chris Parker □ Sat phone

## Getting There - Weather



#### Visit NWS Key West

- Latest Wefax forecast
- Latest Gulfstream data
- No VHF/Inet/cells at Dry Tortugas
- Latest forecasts only by HF radio or satphone at DRTO

## Getting There-W Carib Weather

- SPaws experience 2007-08
- Highest Seas: 8 feet (swell)
- Highest Winds at Anchor: 40 knot squalls
- Highest Winds on Passage: 30 knots
- Average Winds on Passage: 5-10 knots
- Some Rain and Lightning (during rainy season)
- Mostly sunny with light winds

# Getting There – Clearing In



NW-Most Convenient

□ Isla Mujeres, Mexico (check)

Ambergris Cay or Punta Gorda, Belize (\$0-\$15)

Livingston (Rio Dulce),Guatemala (\$99)

□ Bay Isls, Honduras (\$0)

DON'T Clear In / Out

Cozumel, Mexico

Belize City, Belize (\$120)

# Getting There – Clearing In

SW-Most Convenient
 Providencia (Col) \$90 in/out
 San Andreas (Col) \$100
 Cartagena, (Col) \$60 in/out
 Bocas del Toro (Pan) \$150
 Colon (Pan) \$89 + agent

Issues Clearing In/Out

- Porvenir (San Blas), Panama
- Obaldia (San Blas),
   Panama Barranguilla



#### Getting There Routes & Distances



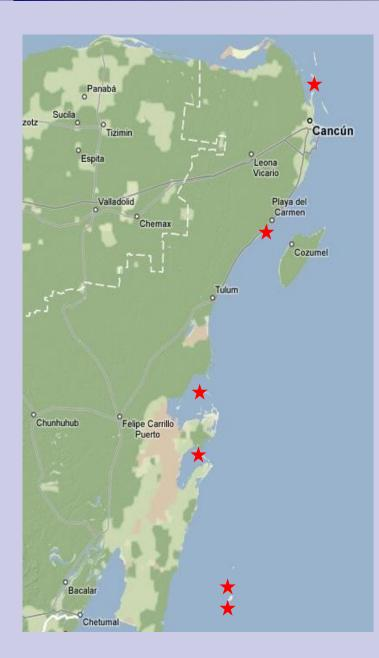
Fm DRTO

Isla Mujeres
3days / 310 nm
Ambergris Cay
4-5d / 500 nm
Livingston (Rio Dulce)
5-6d / 630 nm
Bay Islands
5d / 560 nm

## 3 Places

Summary Mexico Belize Guatemala Honduras Panama Colombia



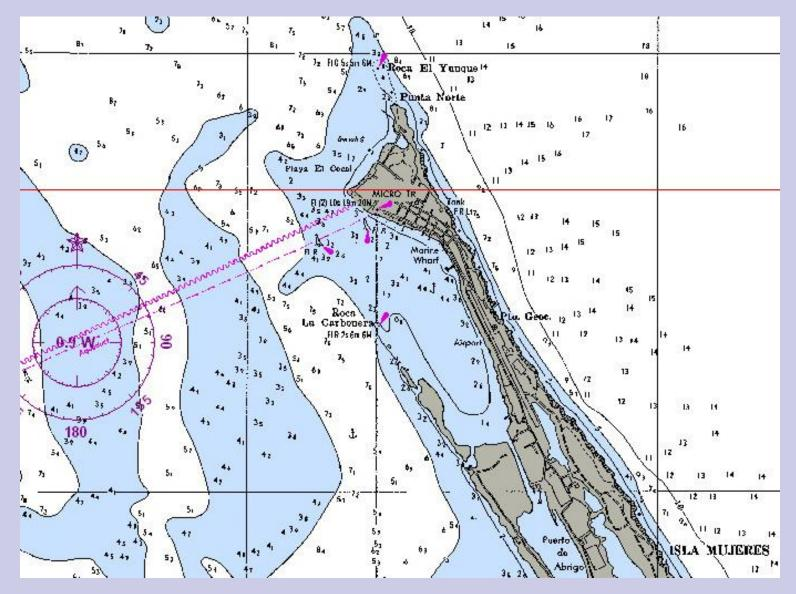


## Mexico – Cruising Yucatan

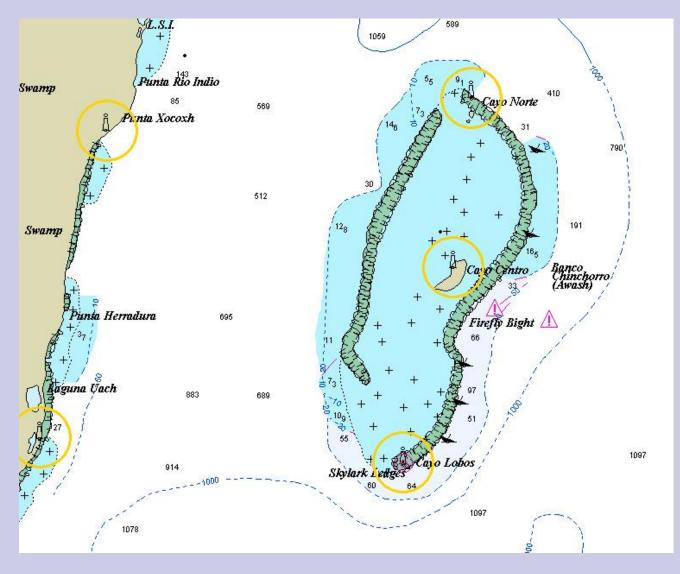
Can coastal day hop

- NE coast very touristy
- Some south current
- National Zarpes?
- Cozumel not cruiser friendly

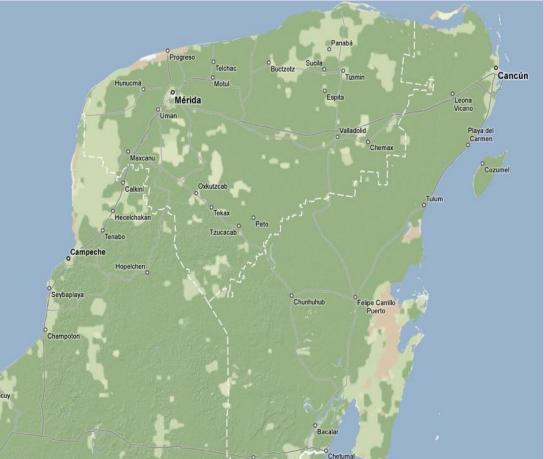
### Isla Mujeres



#### Chinchorro Bank

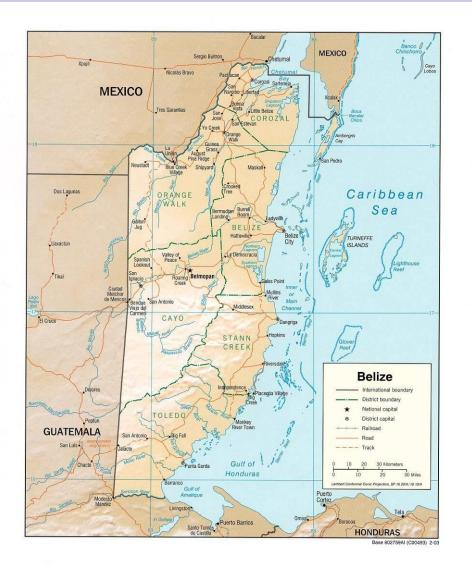


#### Mexico - Inland



- Mayan ruins superb but crowded
- Great bus system
- Lots of tourists
- Cancun like Miami Beach

## **Belize - Cruising**



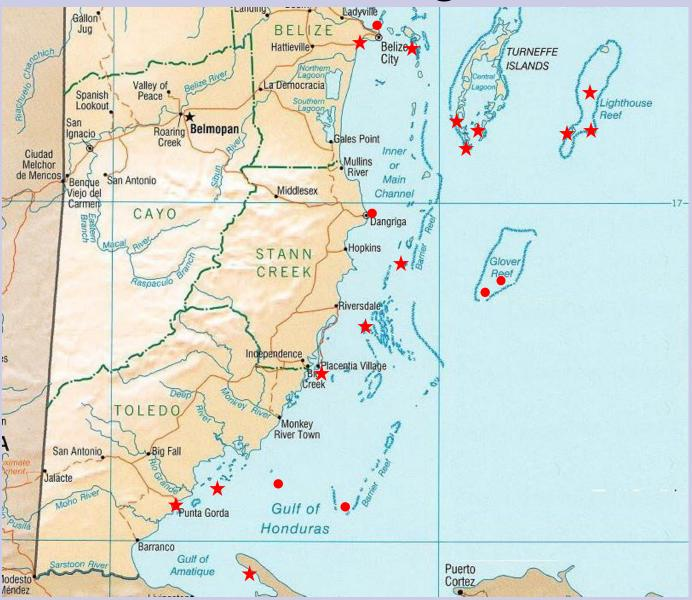
#### Atolls are best diving

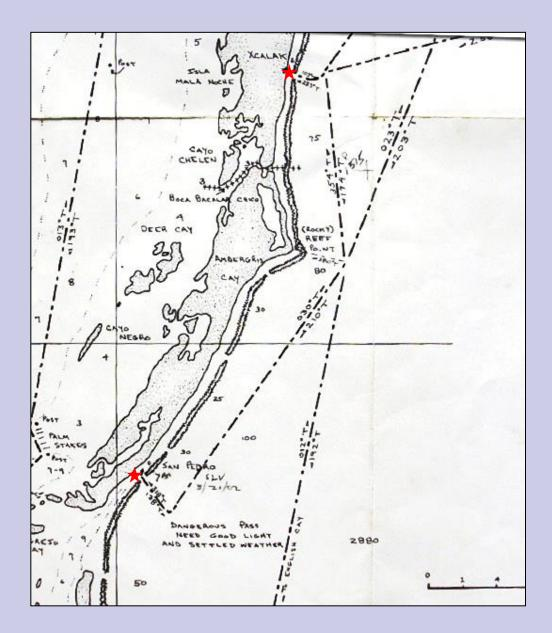
- Great sailing N/S inside outer reef
- Clearest water off shore
- Park anchoring fees
- Few repair facilities

## **Belize - Cruising North**



## **Belize - Cruising South**





# Ambergris Cay

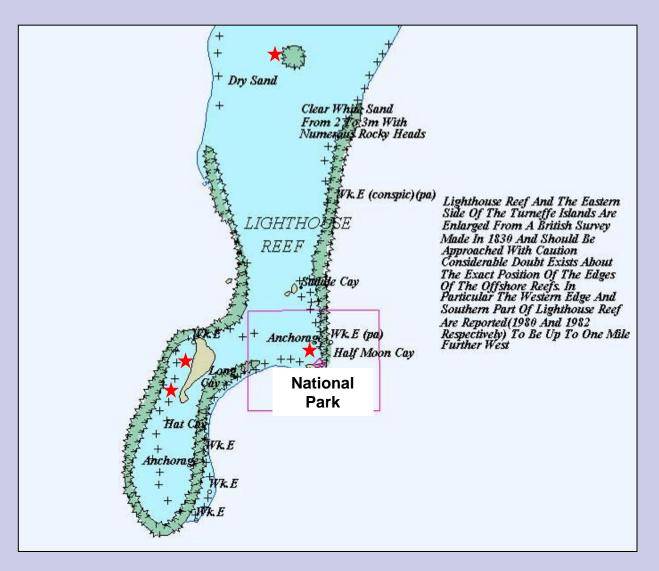
Caution: Entry through reef can be dangerous if strong south easterlies greater than about 20 kts

## **Cucumber Beach Marina**

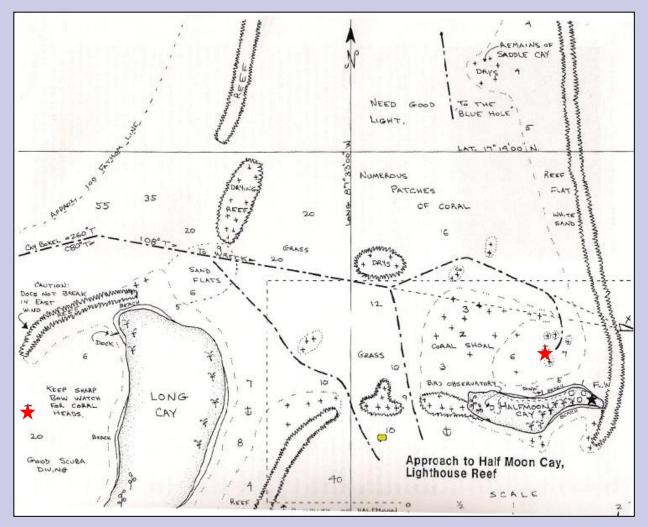


- Only convenient marina for boat during inland travel
- Fuel, all amenities
- Not cheap
- Max 6' draft at high tide

## Lighthouse Atoll



## Lighthouse Atoll



Chartlet from Freya Rauscher Guidebook

## Half Moon Cay, Lighthouse Atoll





#### The BEST diving

- National Park
- Vertical wall
- $\square > 100'$  visibility
- Very secure but shallow anchorage
- 10 nm N to Blue Hole

## The Blue Hole



## **Turneffe Atoll**





## Placencia

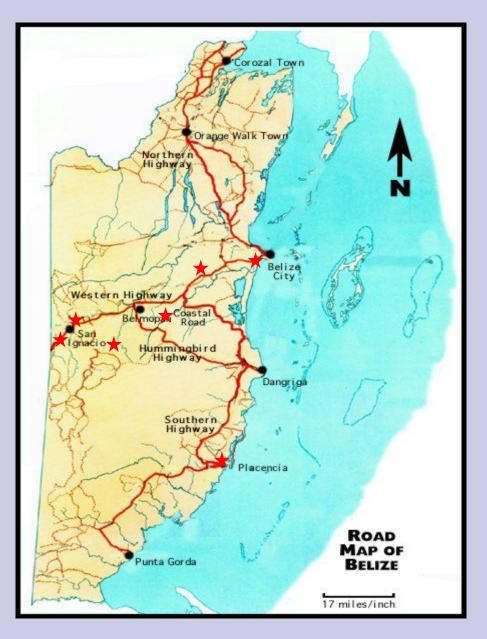
- Popular hangout for cruisers
- Fuel and water avail
- Check in/Check out (but convoluted)
- Somewhat exposed anchorage for cold fronts





## Punta Gorda

- Best place to check in to/out of Belize
- All officials at dock
- Exposed anchorageuse AM only
- Protected anchorage 2 hours North
- 2 hours from Rio Dulce entrance



## Belize - Inland

- Inexpensive bus travel
- Great but expensive things to do
- San Ignacio tour center
- Licensed professional tour guides
- English spoken

## San Ignacio



## **Caves Branch Tubing**







## ATM Cave







## **Xunantunich**



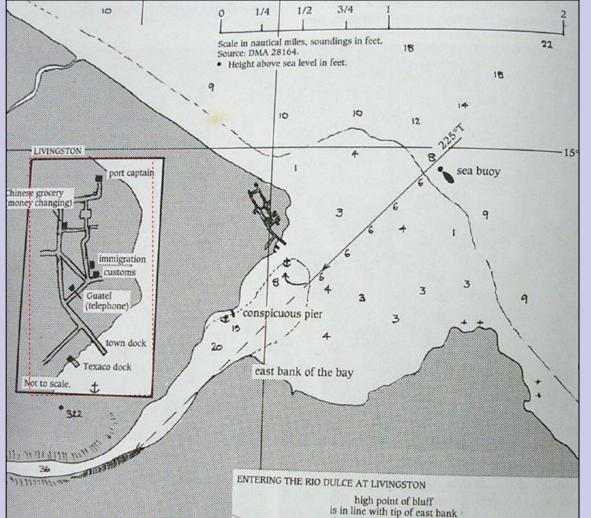
## **Belize** Zoo



#### **Guatemala - Cruising**



## Crossing the Rio Dulce Bar





## Livingston, Rio Dulce



### **Rio Dulce Canyon**





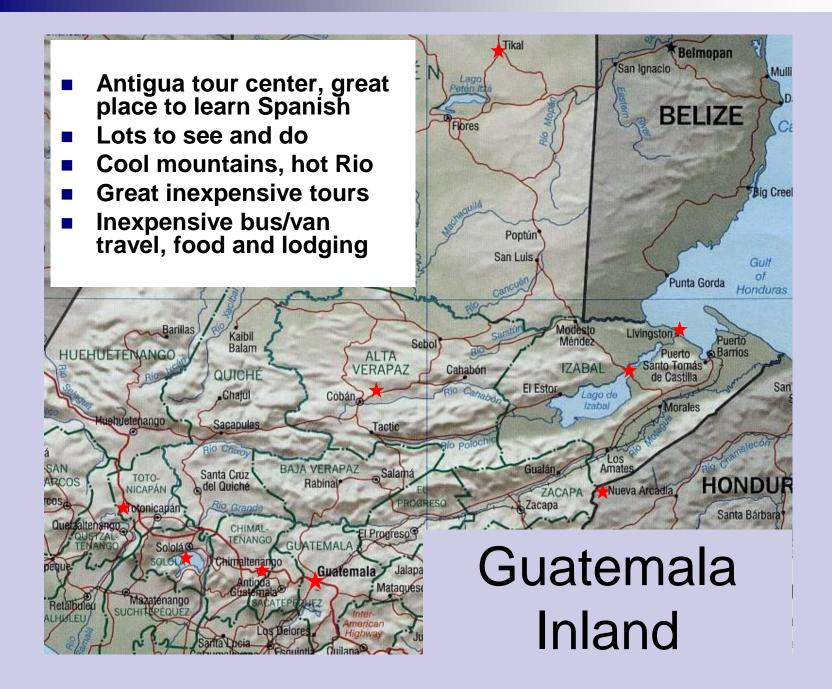


#### Fronteras









## Castillo - Spanish Fort







## Antigua









#### Lake Atitlan









#### **Chichicastenango Market**













### Pacaya Volcano












#### Finca Ixobel







### Semuc Champey







### Honduras - Cruising

- Bay Islands best cruising
- Great diving
- Many anchoring spots, few marinas
- English spoken
- Parts/mail shipping and importation available



### Utila








#### Utila



# Roatan



#### Roatan







### Guanaja



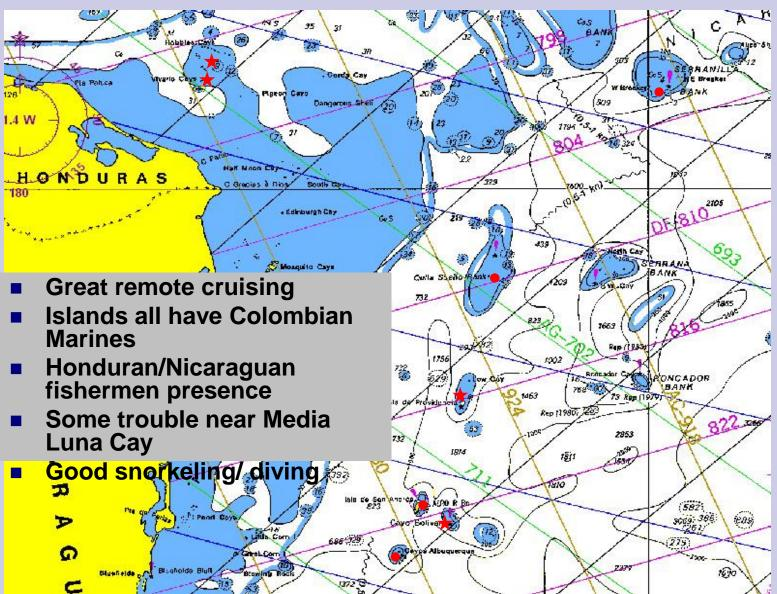




#### Guanaja



#### **Colombian Offshore Islands**

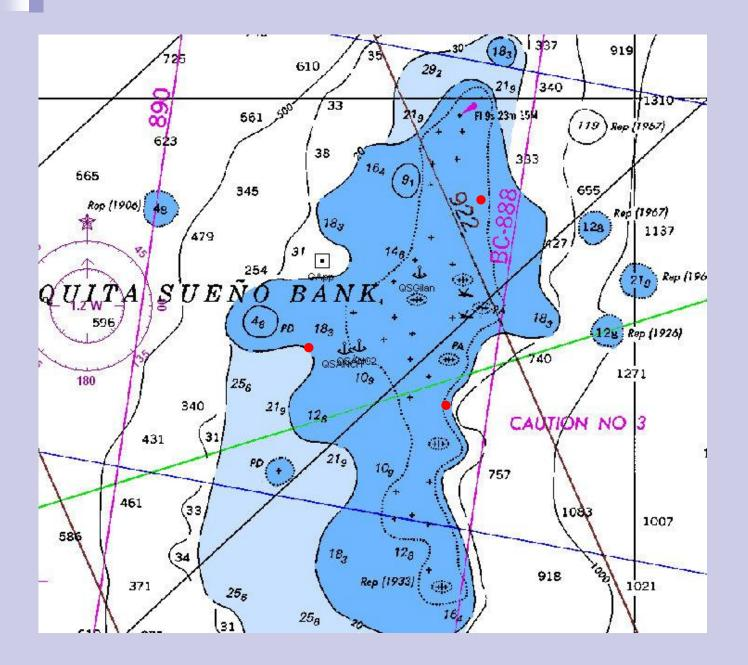


#### Vivarillos/Hobbies Cayes









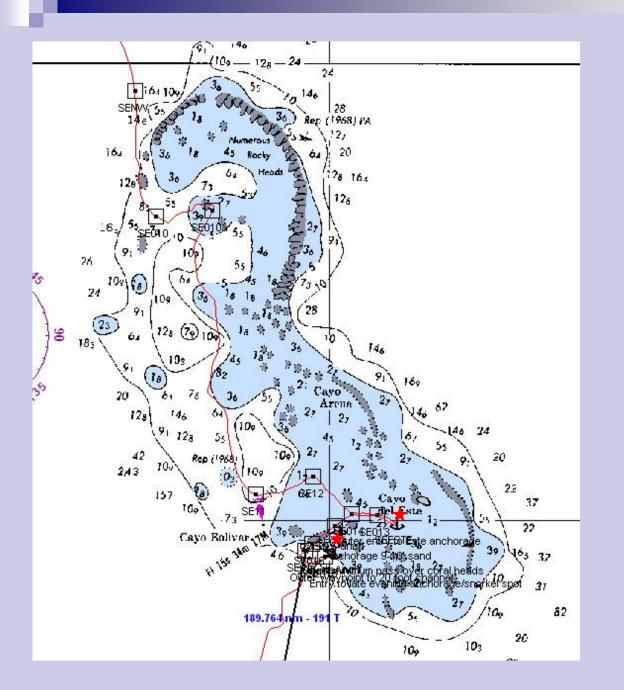
Quita Sueno Bank





#### **Providencia Island**



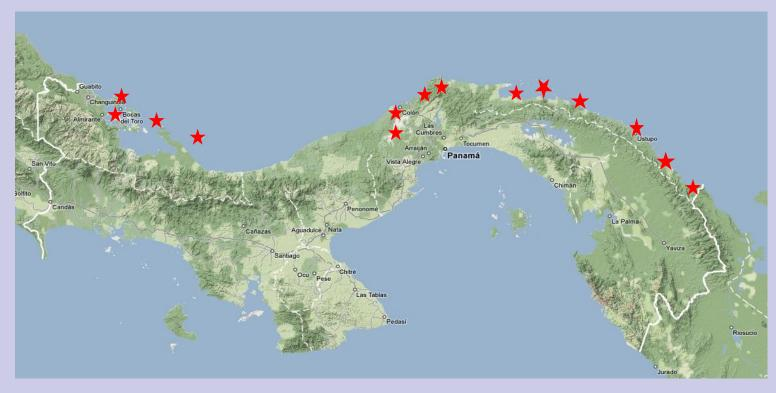


Este Sud Este Islands

> 15 Mi SE of San Andreas

#### Panama - Cruising

- Generally mild seasonal cruising
- International cruising communities
- Gateway to Panama Canal
- Highlight is San Blas
- Good marinas and boat repair facilities







#### Bocas del Toro



# Chagras River











### Colon

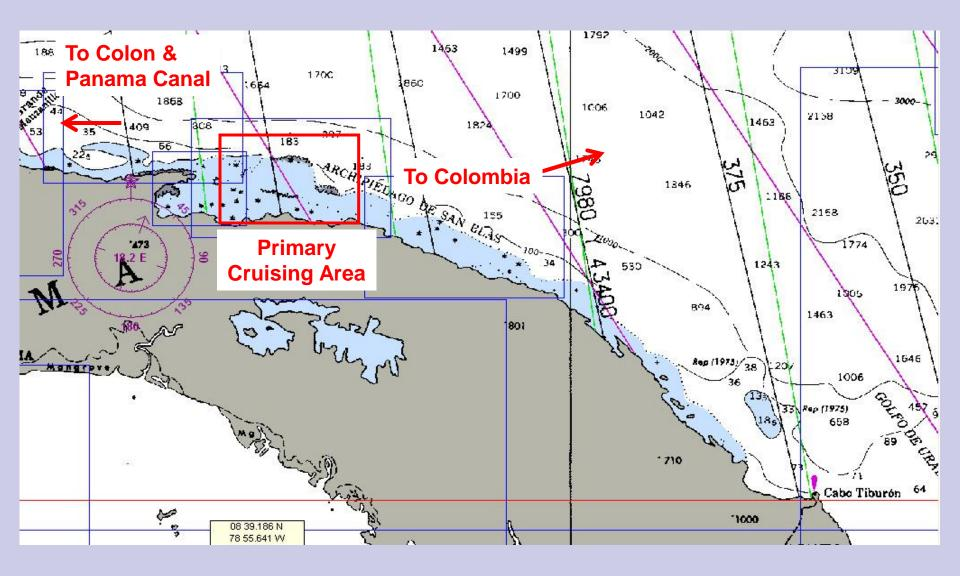


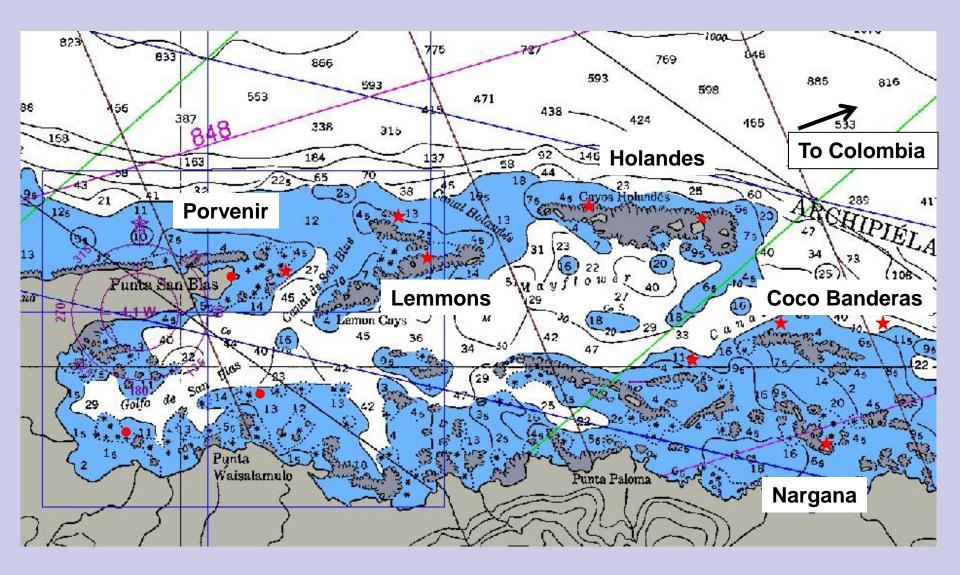
#### Porto Bello































#### SE San Blas









#### Panama Canal







#### Colombia – Cruising 5 Bays **Baranguilla** Few good anchorages US military presence Colombian Coast Guard-1833 2048 great cruiser security 1097 Little diving Cartagena Usually Insurance rider **Rosarios** & Baru 2720 San Bernardos 314 1 1298 102 / 6.00 **Isla Fuerte** 2450 645 135

Chair -

### Sapsura







#### Islas Rosarios, Baru







#### Colombia – Inland



- Best inland travel
- Lots to see and do
- World class hiking
- Cartagena is best
   Spanish colonial city
- Cheap good bus travel, food, lodging

## Cartagena











#### **Ciudad Perdida**



### **Ciudad Perdida**












#### San Augustin



#### Popayan







#### Salento











#### Manizales







## Bogota



SPaws W Carib Travel Summary 17 June 2007 – 12 Sep 2008 Miles Traveled 3507

- Engine Hours 640
   Nights 476
  - 10 On Passage
  - 191 At Anchor/Mooring
  - 275 In a Marina
    - 8 mos in Rio Dulce/Cartagena
    - 58 in the U.S.
    - 67 Inland Travel

## Highlights

#### Cruising

Belize Atolls, San Blas Islands, Colombian Offshore Islands

#### Inland Travel

Guatemala, Colombia, Belize

#### Scuba Diving

□ Belize Atolls, Honduras Bay Islands

#### 4 Resources

#### Guides

Cruising-Bluewater Books, Amazon.com, cruisers, etc
 Travel-Lonely Planet, Footprint Guides and ebooks

#### Charts

- Paper-SSCA, Belleview, cruisers, retailers
- Software-Internet, retailers, cruisers, SeaClear scans
- SSCA Bulletins-paper, CD, ebulletins

#### Internet

- Cruisers' websites-svsoggypaws.com, etc
- Backpacker websites
- Noonsite.com-J Cornell
- Travel discussion groups-Thorntree at LonelyPlanet.com, etc
- Full list with links on svsoggypaws.com

