Soggy Paws Adventures 2010 - 2011

Ecuador – Galapagos – Easter – Pitcairn – French Polynesia – Hawaii – Cooks – Samoas - Tonga



-

agy Paws .

Proud Member of



Seven Seas Cruising Association

www.ssca.org

Florida to the Panama Canal

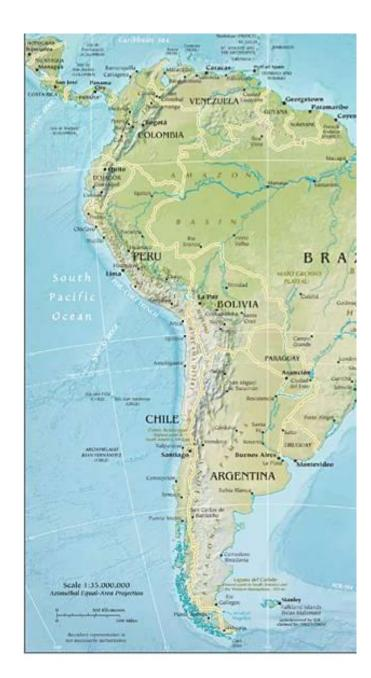
May 2007 to Sep 2008

- Mexico
- Belize
- Guatemala
- Honduras
- Panama
- Colombia



Sep 2008 - 2009

- Pacific Panama
- Costa Rica
- Ecuador
- 3 Trips 'Inland'
 - Chile & Argentina
 - Peru
 - Ecuador
- Haulout and Major Refit







Leaving Mainland Ecuador January 7, 2010

NE



Fresh Tuna for Dinner!

Our "Underway" Fishing Gear

A Visiting Booby

Dawn Landfall San Cristobal, Galapagos

January 11, 2010

Soggy Paws' Route thru the Galapagos

•

 \bigcirc

Jan 11 to Mar 2, 2010



Puerto Moreno Harbor



Official Galapagos Check-In

(and

Coast Guard Our Agent Port Captain Medical Officer Agricultural Insp

The Streets of San Cristobal A Big Surprise

NCO DEL PACIFICO

410

1

Sea Lions Own the Waterfront

-



Marine Iguanas

March March

NN/12.

Galapagos Tortoise - 5' long, nose to tail

Avg lifespan ~150 years





Galapagos Tortoise Breeding Program

Hatchlings

Land Iguanas

Galapagos Penguins



Wildlife in the Isabela Anchorage

Sea Lions



Iguanas

Penguins

-

n

Kingfisher

Blue-footed Boobies

Boobies Fishing

22

A Se

12

3ª

Fr.

62

5

W.Y

THE

Snorkeling with Sea Lions





Exploring Lava Tubes



Dive Trip to Isla Tortuga

100

Sightseeing Trip on Isla Isabela



All Goods are Moved Manually

REYSAU

Typical Galapagos 'Cruise Ship'


EALAPAGOS ECUADOR

Pre-Departure Preparations

Provisioning



Pre-departure rig inspection We find a cracked toggle on the backstay!

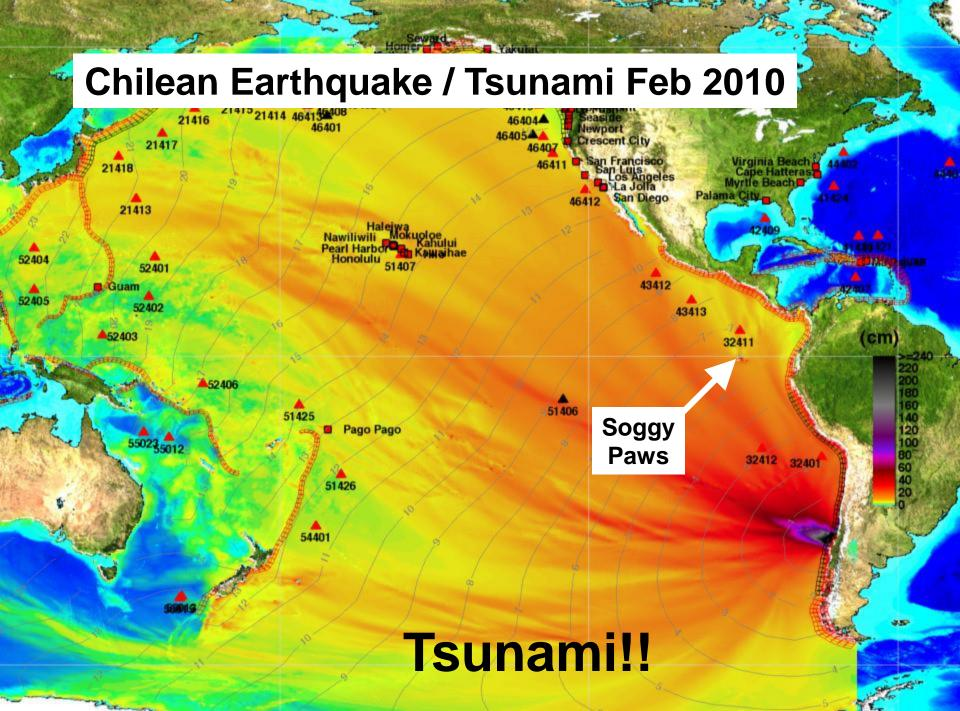


Topping off with \$1/gal Diesel

Movill

RANSE

MOTOR



Finally Ready for the Southern Ocean

Galapagos to Easter Island



Galapagos to Easter Island







"Henry" is Finally Steering!!

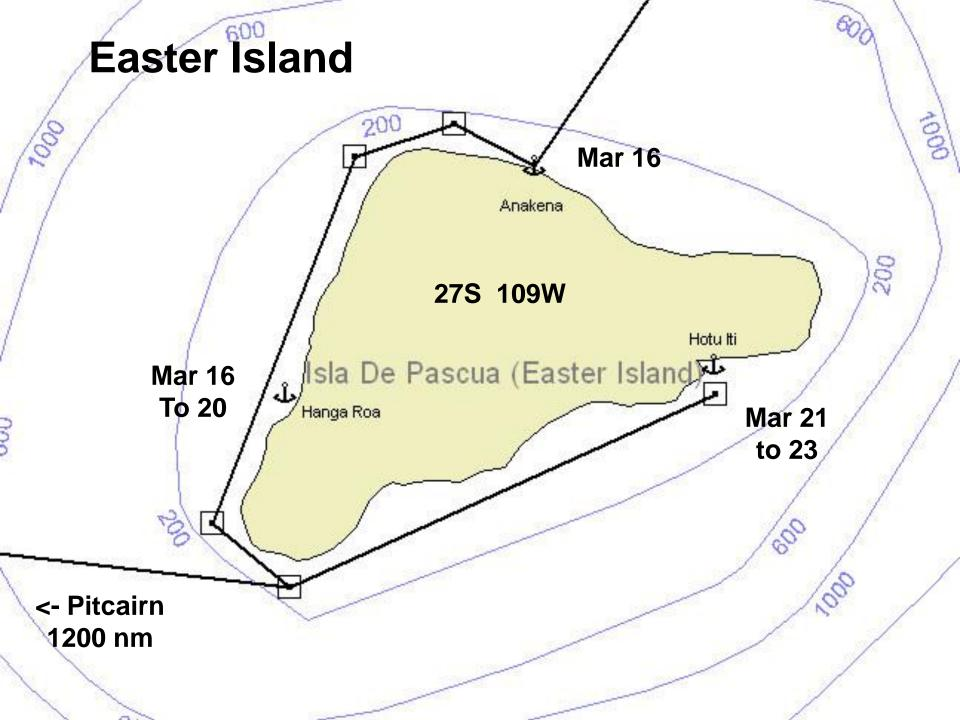
Radio Sched 2 Times a Day

NT 8H3

Yet another gorgeous sunset at sea After 2 Weeks at Sea... Landfall at Easter Island

Anakena Beach

Moai on the beach at Anakena



The best anchorage at Easter Island – An open roadstead

Checking In


đ

Navigating the Surf

On an Easy Day







Exotic Statues Everywhere





~ 32' high 80 tons .

NO SHEELSO

a



Fallen Moai



Cave Paintings



"Birdman" Island

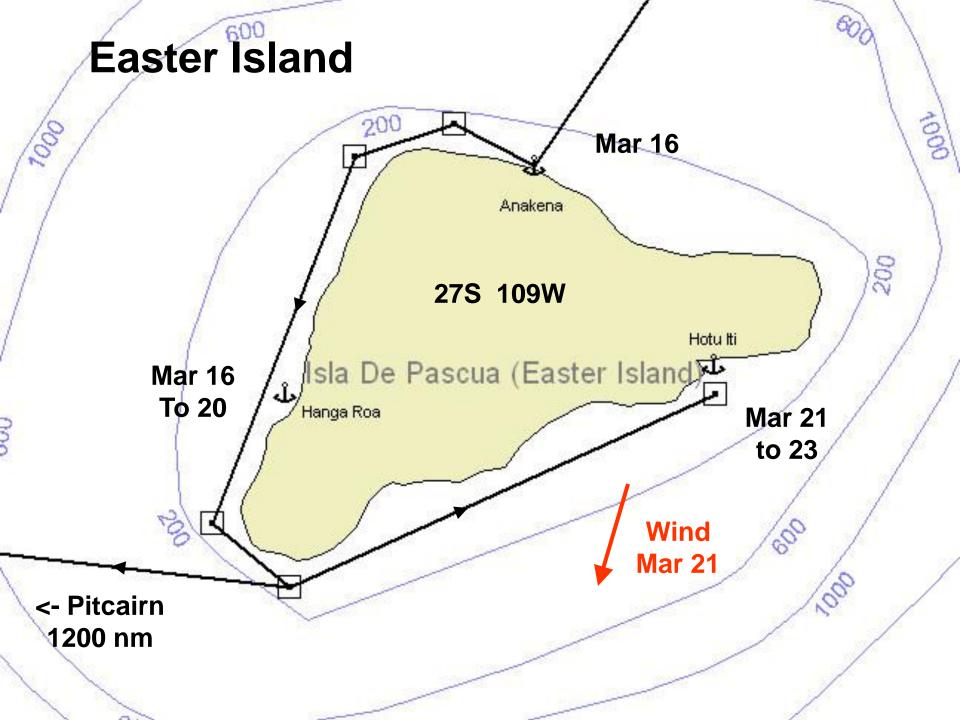
all the deside

Houses with No Wood Left on the Island





Conditions Get Bad at Hanga Roa We Move to Hotu Iti

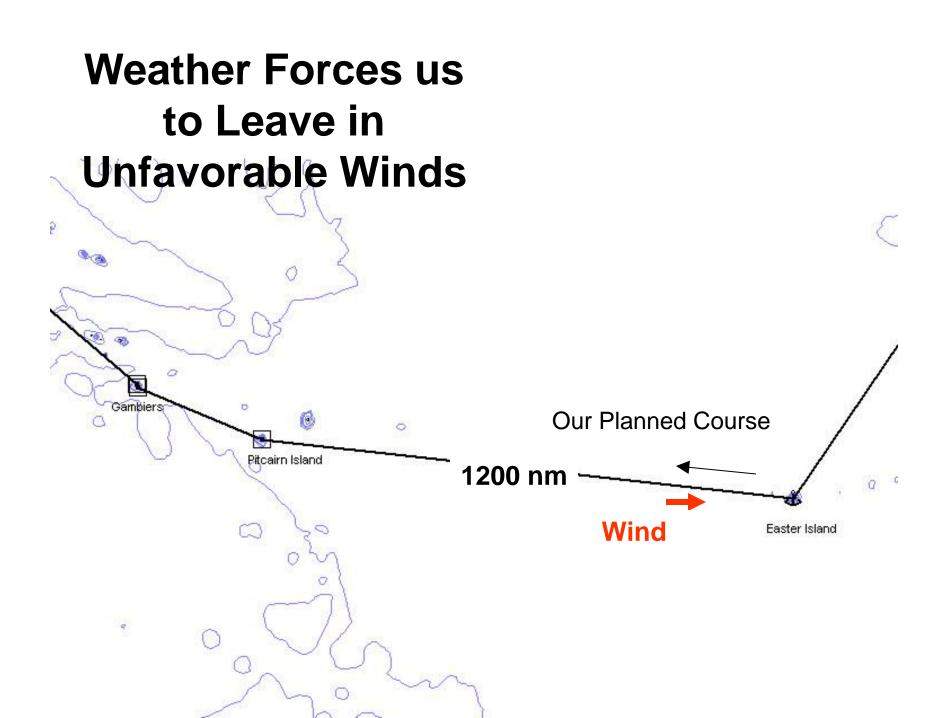




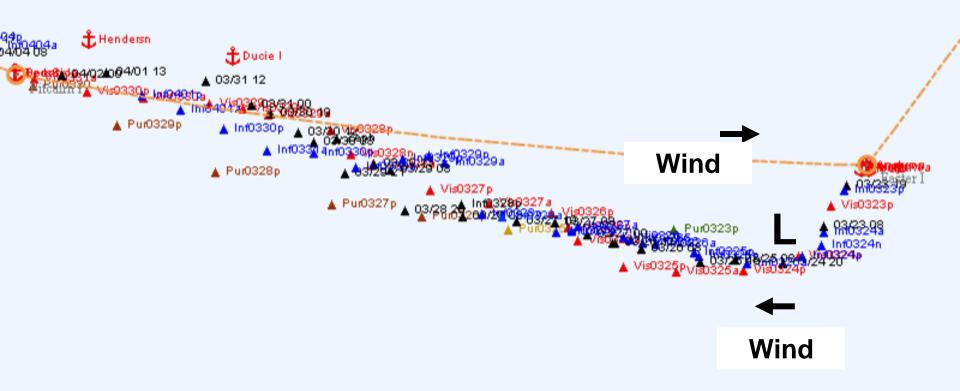


A Wild and Roll-y Anchorage VHF: "All boats must leave, there is no safe port in the coming weather"

The Navy Comes to Hotu Iti to Check us Out



Our "Slingshot" Weather Strategy



Bad Weather Makes Great Sunsets

Flying Fish in the Cockpit ??!!

35 Kts for 12 Hrs then 2 days of motoring!



Land Ho! Pitcairn at Last!

Pitcairn Facts

- Settled by the mutineers from the HMS Bounty in 1790 (Fletcher Christian)
- Chosen because inaccessible and remote
- 9 Mutineers, 17 Tahitians landed
- Bounty eventually burned and sunk
- Mutineers not discovered again until 1808
- Today
 - Self-governing British Protectorate
 - Population 48, mostly Bounty descendants
 - Still remote and inaccessible (no airfield, no harbor)

Approaching Bounty Bay April 2









Agriculture & Immigration Officers

Lunch with Tom & Betty Christian

0

WELCOME TO THE CHRISTIAN HOME

EST. 1966



Sightseeing, Pitcairn Style





Ship Landing Point



View Across the Island

Landing Area







John Adams' Grave



A Record Number of Boats

Friday Night Potluck on Pitcairn

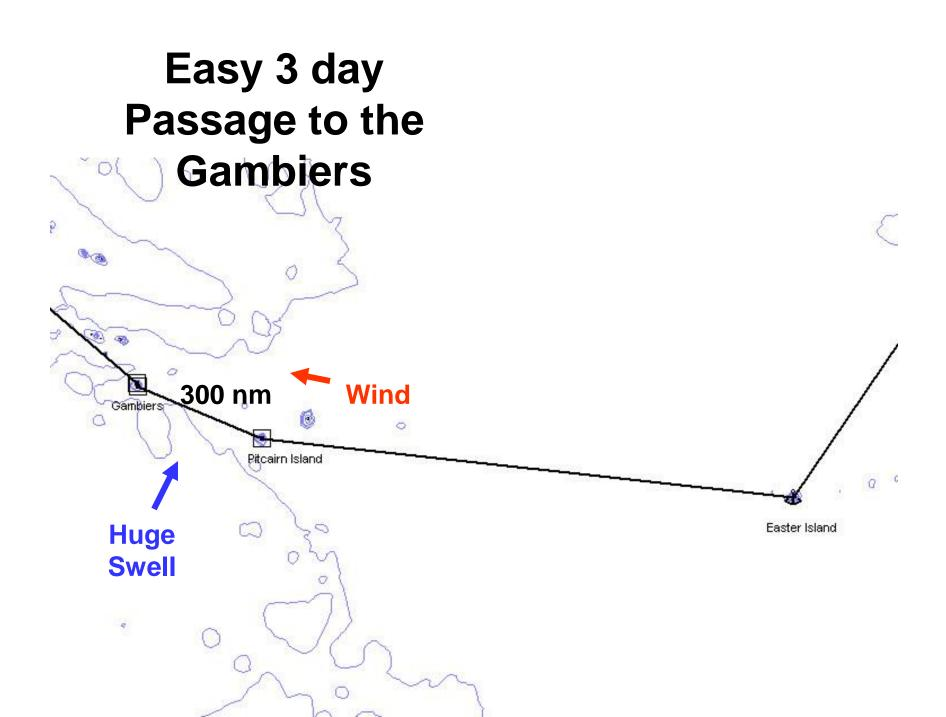


Fruits & Veggies Grown on Island

DRESSED HOLEAT

N4

Unfavorable Wx Coming Goodbye, Pitcairn



Wing-on-Wing Main vanged to leeward,

Main vanged to leeward, jib poled to windward, staysail centered

Gambier Islands, French Polynesia April 6

Gambier Islands, French Polynesia April 6

GENDARMERIE

The Great Diesel Caper (3 boats-150 gals-5 gal jugs)

NUKUHAL




Wifi, Fresh Bread, and "Pamplemousse"



Gambiers Cruising







Hiking Mount Duff

The Town & Anchorage

A Visit to a Pearl Farm

Cleaning Oysters



Seeding the Pearl

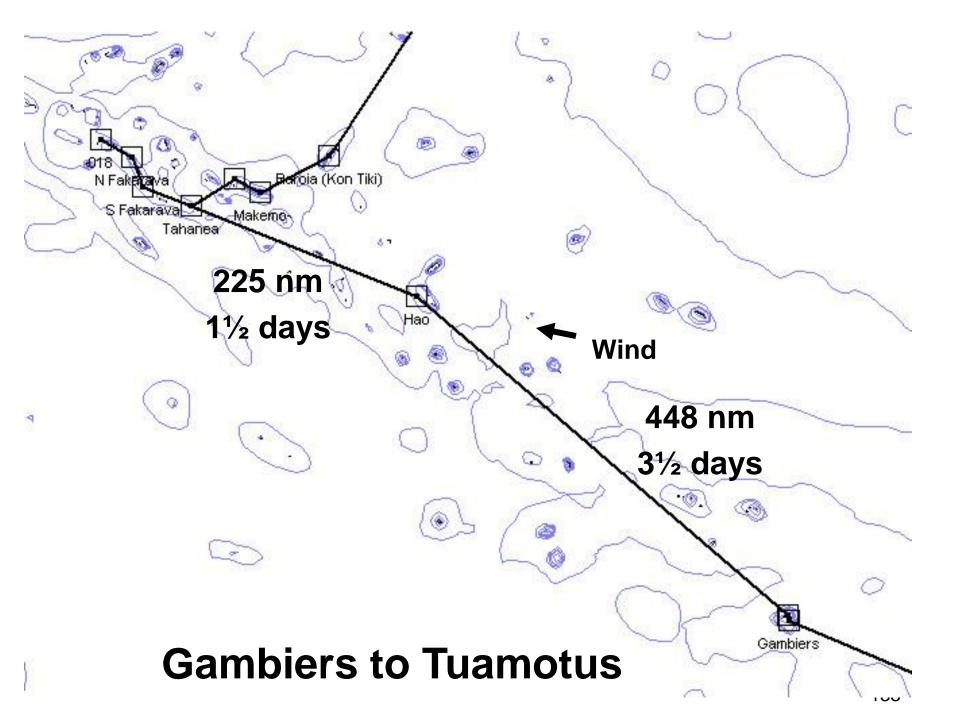


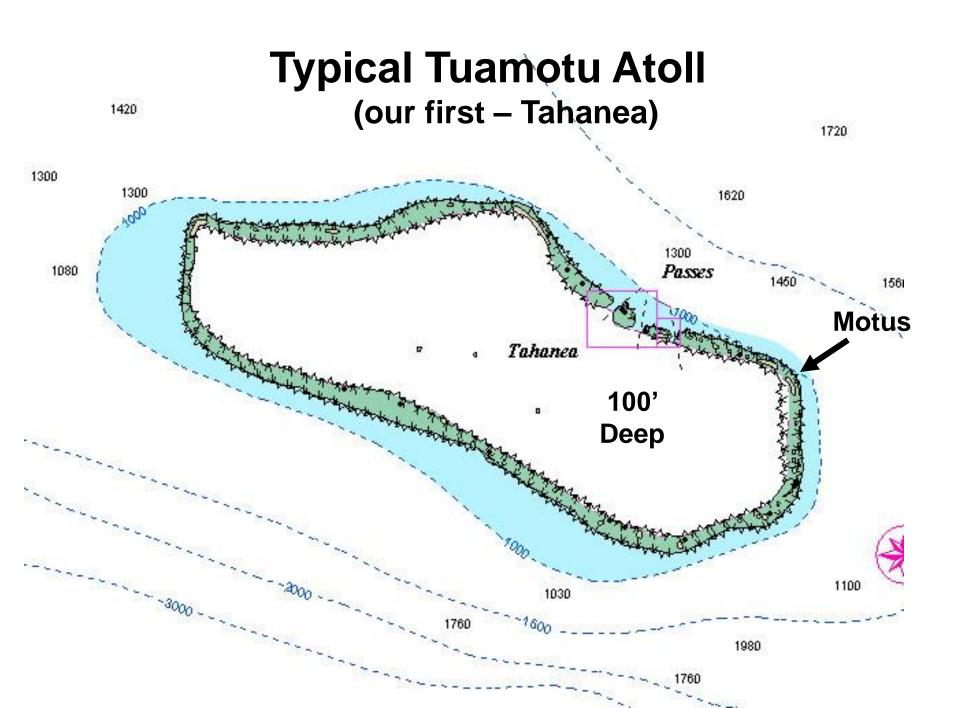


Our Uncharted Anchorage e

A Feast of Poisson Cru & Canard

Poisson Cru





Approaching our First Atoll

Beachcombing in Tahanea





South Fakarava



Pass Diving with Dinghy in Tow

The Sharks of South Fakarava



Sailing Inside the Atoll

Dave Filling Dive Tanks

Some Fish Looked Familiar

Others Looked Strange

Regal Angelfish

Longfin Bannerfish

Giant Moray



Mantas Feeding



Crown of Thorns

Anemone & Clown Fish



Favorite Dive: The Yellow Dog Canyon





3' Napolean Wrasse

Hospitality, Polynesian Style

Grilled Lobster

Sunday Service in Toau

data to

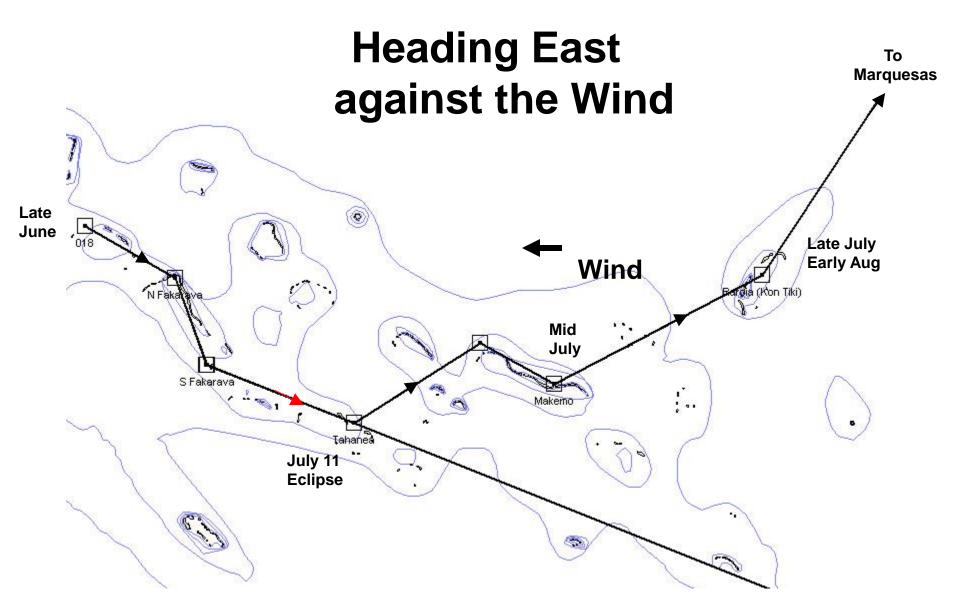
Opening Tuamotu Pearls

Authentic "Tahitian" Black Pearls

Cruisers & Locals "Jam"



Stocking Up for the Long Haul to the Marquesas



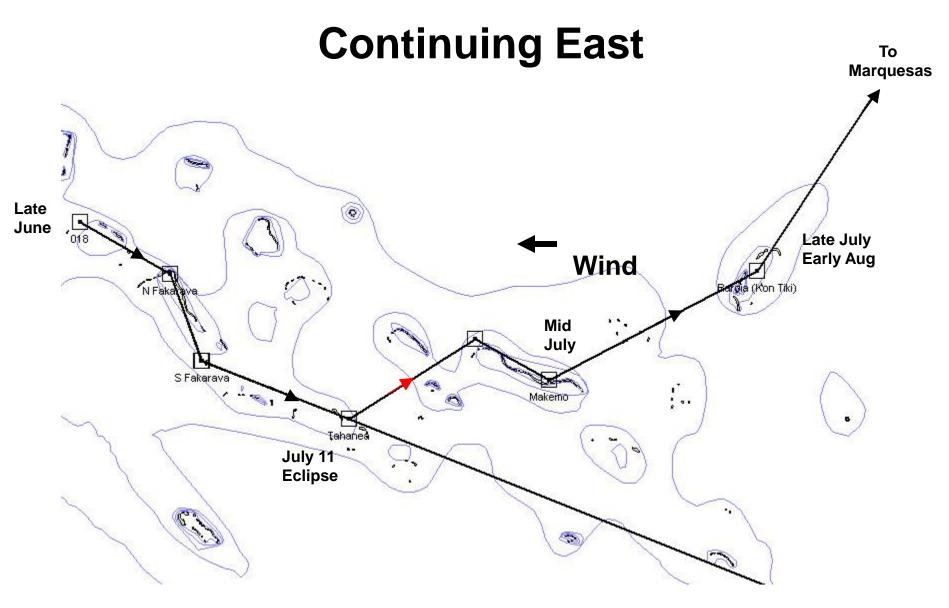
In Tahanea for the Eclipse French Scientists ask for our help

Setting Up Measurement Equipment





Dave Catches the Totality on "Film"

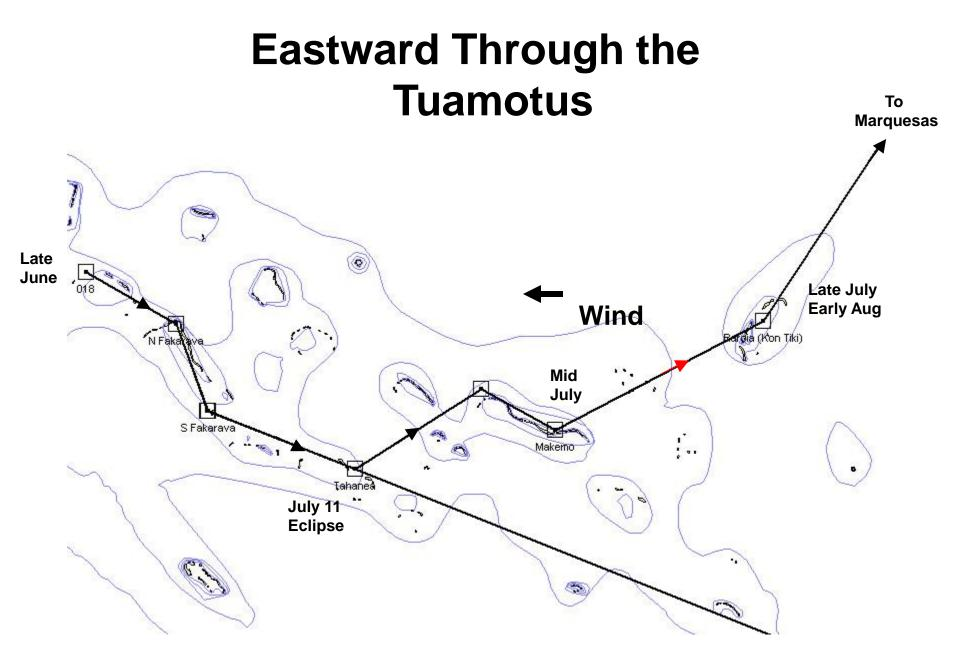


Heiva Celebrations at Makemo



Tied to the Dock for a Blow

Dave Gives a Dinghy Ride



Rarioa – Searching for Kon Tiki Landing

Several Days Later – We Find the Monument



These speet that backed Marin Solat background and WENCERI roll in on August dr. 1982

Lass by CORDS OF STORIADS.

æ

REALET DAWEL LADIN THUT INVEL AND THE DESIGN AND SEMITTING TAXATI SEMITTING TAXATI SEMITTING TAXATI

R. AREENANTING See See Care, Ackards (37, 2002) * The constraints of RANDOM * The constraints of RANDOM * The constraints constraints of paters include a second second include a second second and second second and second second and second second report (10, 2005) report (10, 2005) report (10, 2005)



A DESCRIPTION OF A DESC

BU .- FIRST AND JOHN ME TO MAKE MARKS

A definition to applying the being that

In memory of the pieseer of the pieseers, who dedicated his site to put off the outer imits of human discoveries ... over the imitless second

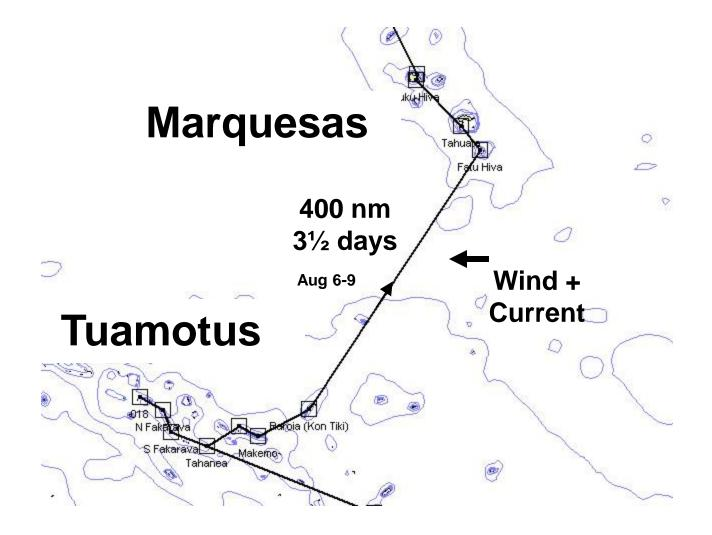
Observation by the Kenton Manuar In 1975. By The One-low and the THE WITCHIL & Represented by the generation, One and One HENDREDGE. United parties with man Dissochery BT Thepresenter parties and parties 1937



Completely Alone for 10 days

Incredible Vistas

Next Stop: The Marquesas




Hard on the Wind for Marquesas



Land Ho! Fatu Hiva

Bay of Virgins Fatu Hiva









Hana Moe Noe, Tahuata

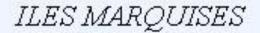
Hana Tefau, Tahuata

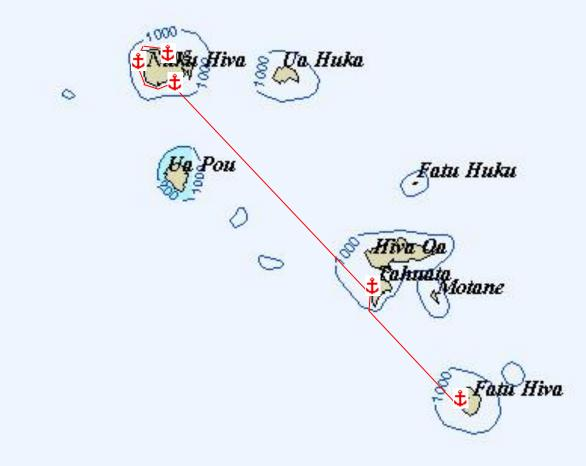
An Ancient Polynesian Boulevard

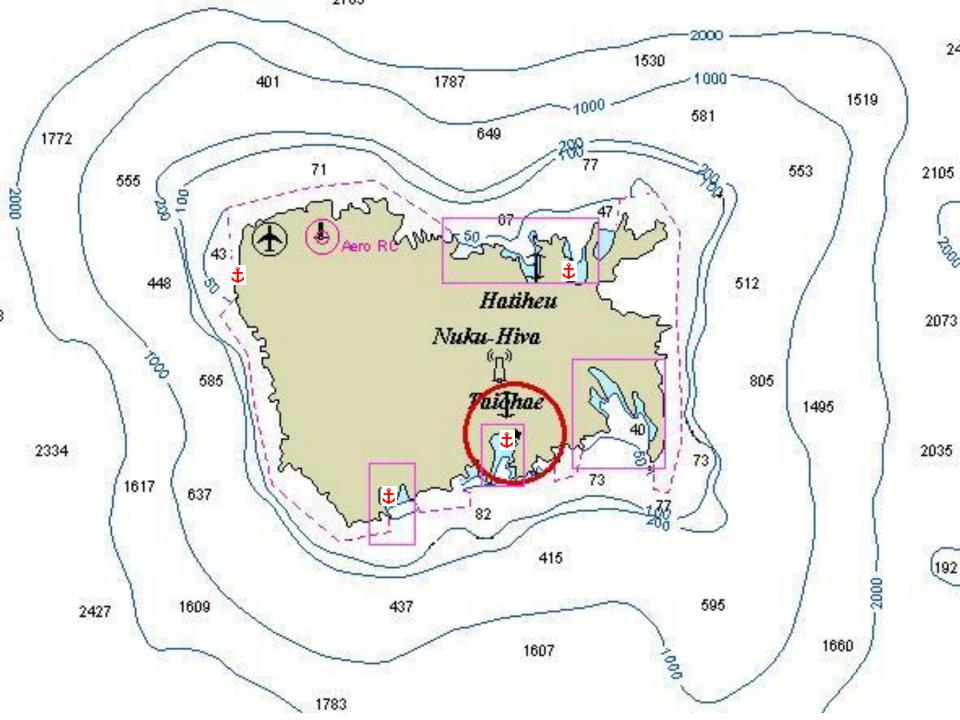
View from the Cross











View of Taiohae Nuku Hiva



Daniel's Bay (Survivor) **MA**

Hiking to the 3rd Highest Waterfall in the Pacific





Through Vast Marquesan Villages

The Waterfall



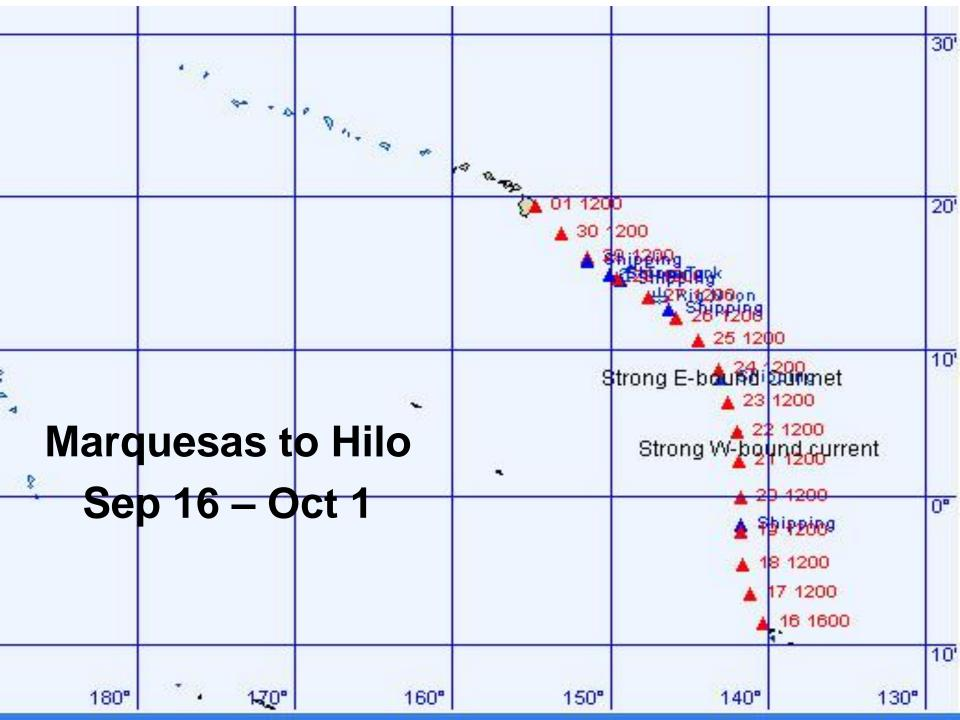
Marquesan Hospitality



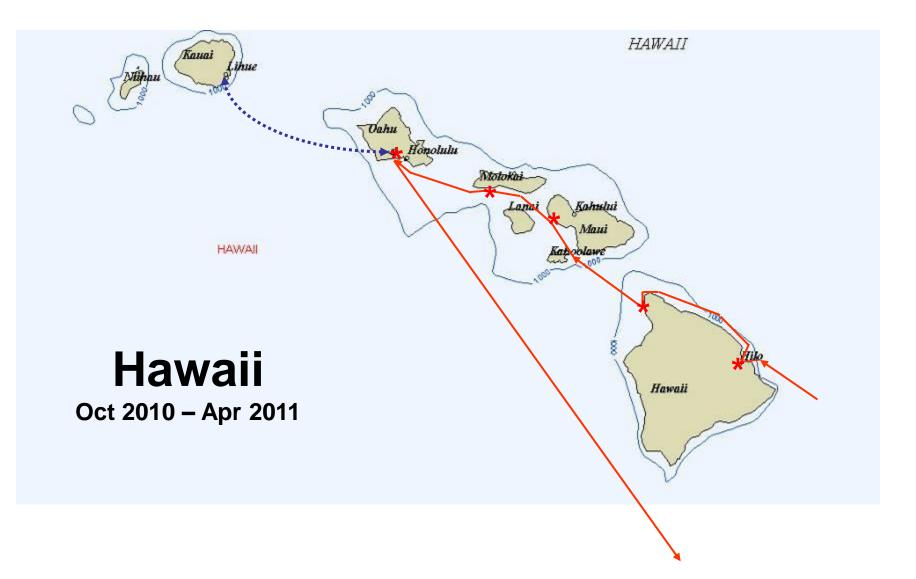


Last Stop: Anaho Bay









LOTS of Boat Work









Some Sightseeing









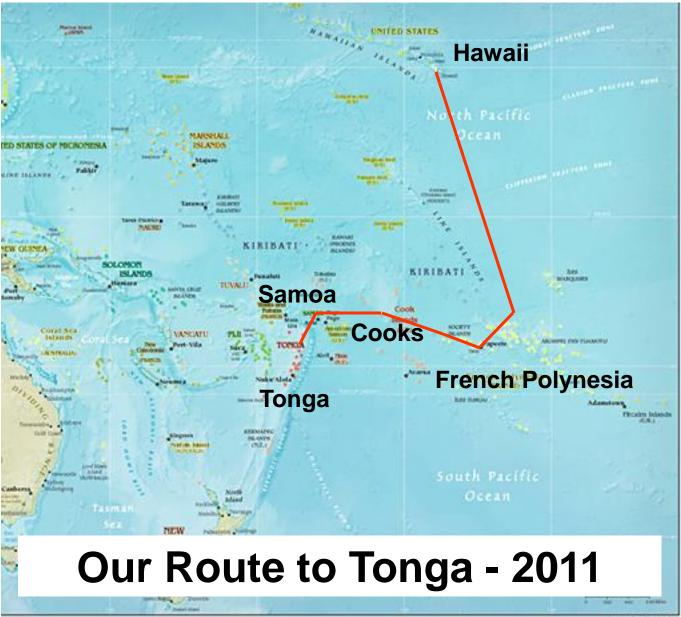




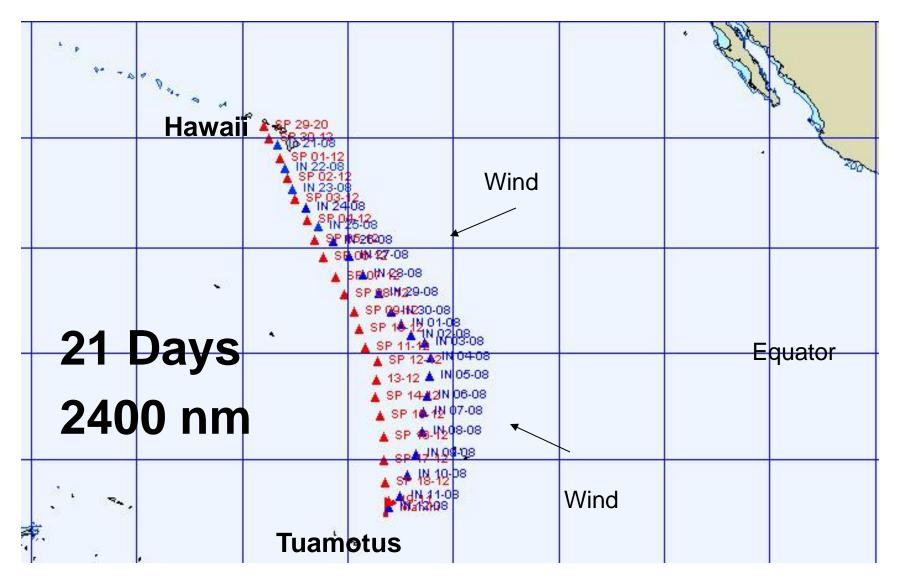


Our Route to Tonga - 2011





Hawaii to Tuamotus




















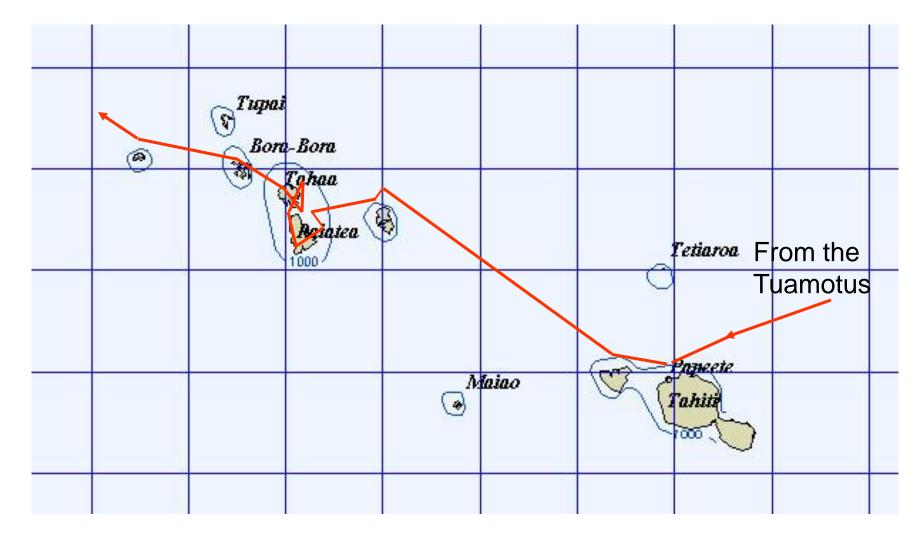







Gorgeous Sunsets

Through the French Society Islands Tahiti, Moorea, Huahine, Raiatea, Tahaa, Bora Bora













Pacific Puddle Jump Rendezvous

Race from Tahiti to Moorea





Dance Lessons for the Guys



... and the Girls



Hiking in Moorea, Raiatea, and Tahaa



Heiva Celebrations - Polynesian Fire Dancing

-

1

Beautiful Anchorages



Bora Bora At Last!



Diving with Manta Rays And Lemon Sharks




Giant Clams



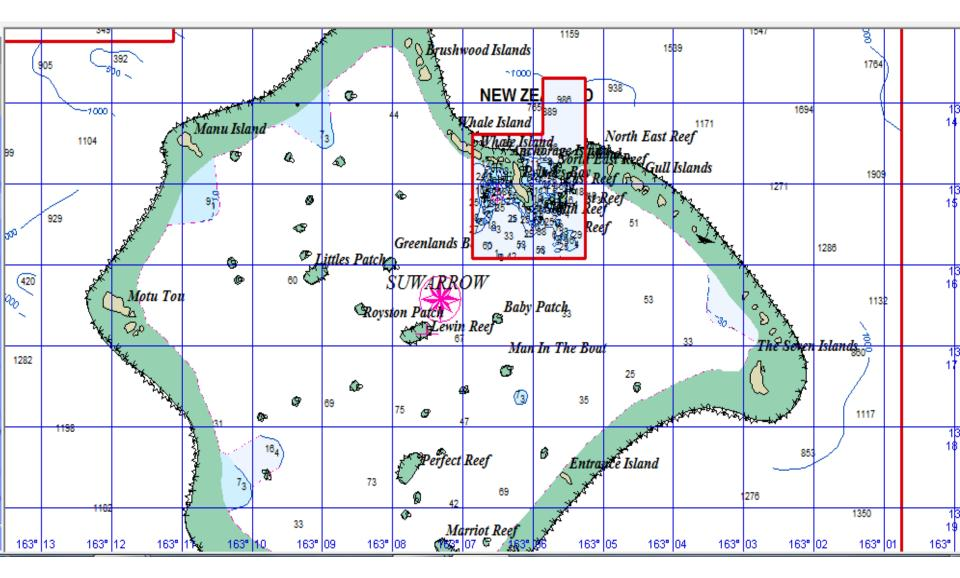
Over Water Resorts






On Our Way to Suwarrow – A Day with No Wind

Suwarrow Atoll



Suwarrow Facts

- Belongs to Cook Islands
- Made famous by Tom Neale's Book
- Now a Cook Islands National Park
- Several day's sail from anywhere
- Only ~100 yachts a year visit















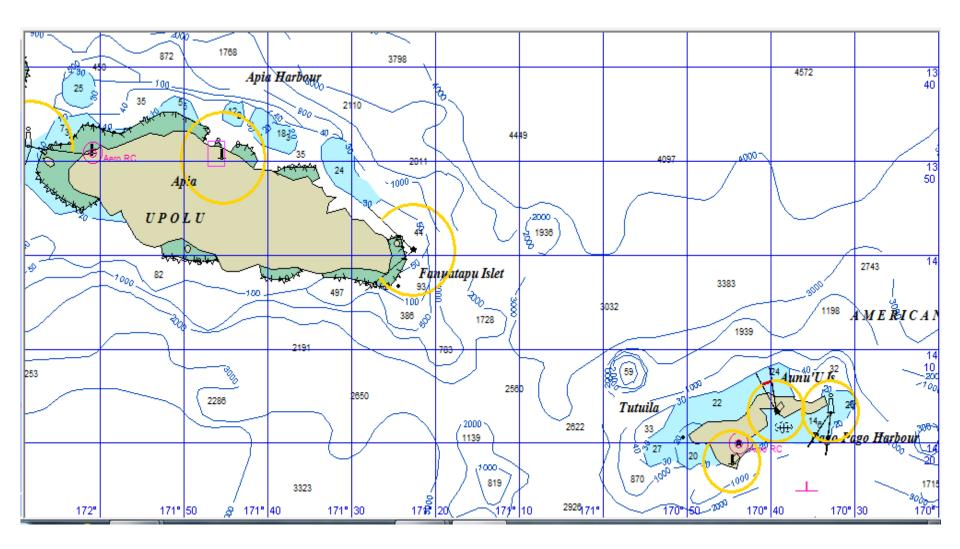









Samoas



Samoas Facts

- 2 Different Countries
 - American Samoa +
 Western Samoa
- Same Language / Heritage
- Traditional Living + Western Influence
- Most churches per square mile in the Pacific









Pago Pago Harbor



The Tuna Fleet In Port

21214

PRINCESS TASM Utulei, America In

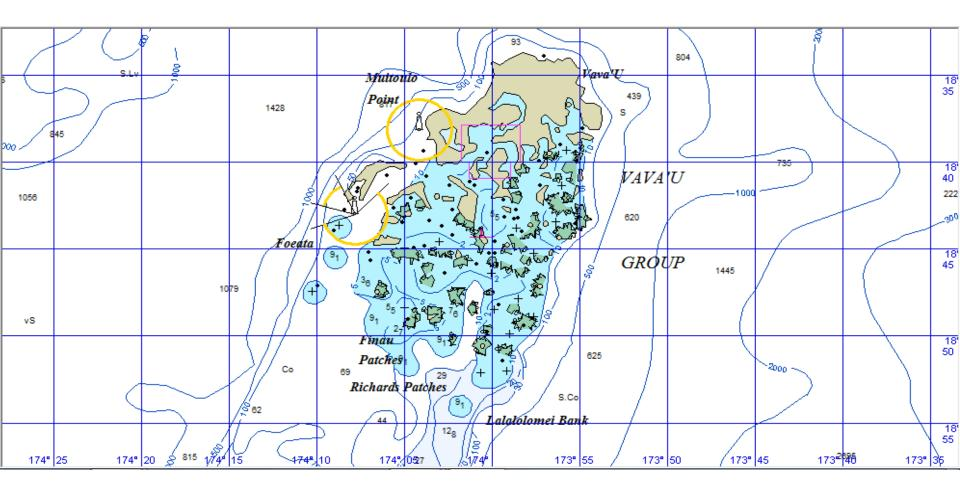


Our Hotel





Vavau, Tonga



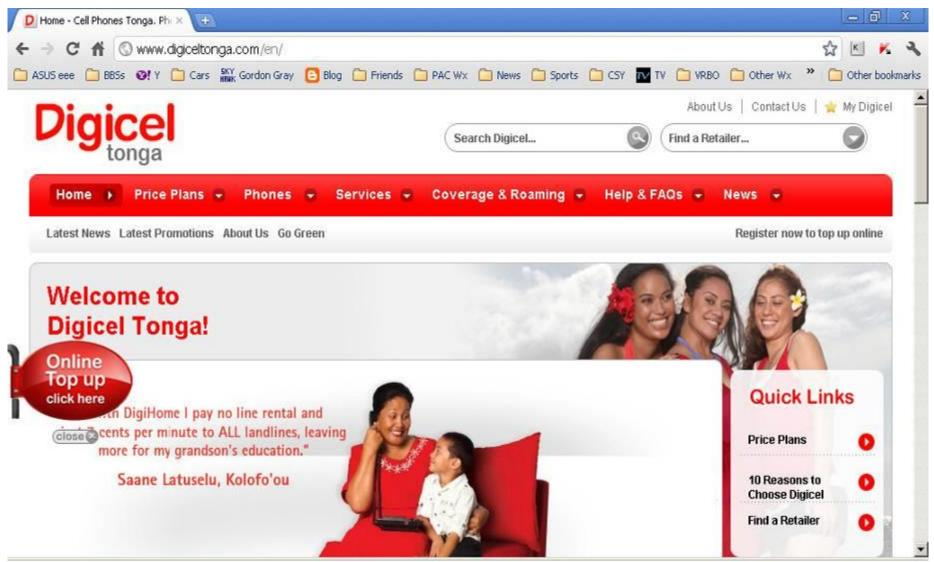
The Kingdom of Tonga



- 176 Islands over 500 miles
- Discovered by Captain Cook in 1773
- Languages: Tongan, English
- British Protectorate in 1800

Traditional Ways

With Modern Influences...



Great Cruising Grounds

Neiafu Harbor in Peak Cruising Season

The Local Market

'UTUKALONGALU MARKET

TESEI IIIIIIIII

SCO















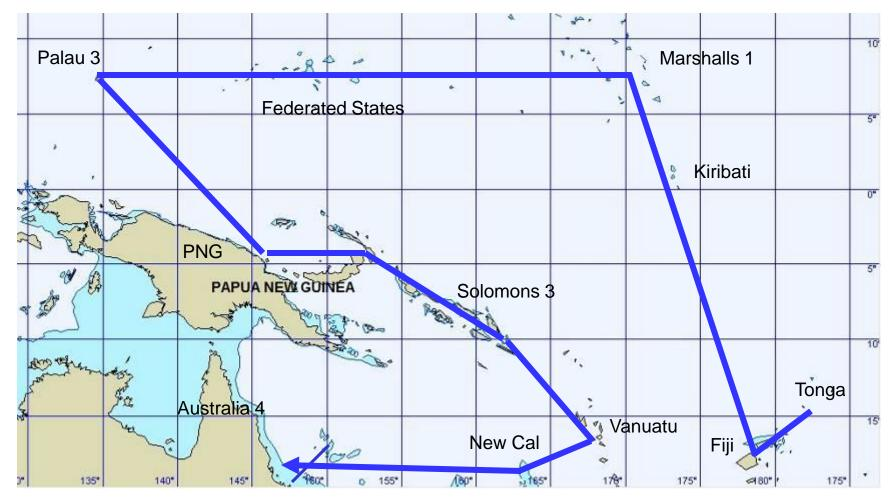
Our Pacific Travel Summary 12 Sep 2008 to 31 Oct 2011

- Miles Traveled (by boat) 15,400
- Countries Visited
 13
- Nights On Passage
- Nights In a Marina
- Included
 - 13 months in Ecuador and Hawaii
 - 135 days in Florida
 - 142 days Inland Travel in Central & South America

109

391

Tonga to Australia via Micronesia Apr 2012-Nov 2016, 7550 nm



More here...

http://svsoggypaws.com

http://svsoggypaws.blogspot.com





The End

...