Soggy Paws Adventures 2012 - 2013

Fiji – Tuvalu – Kiribati – Marshall Islands

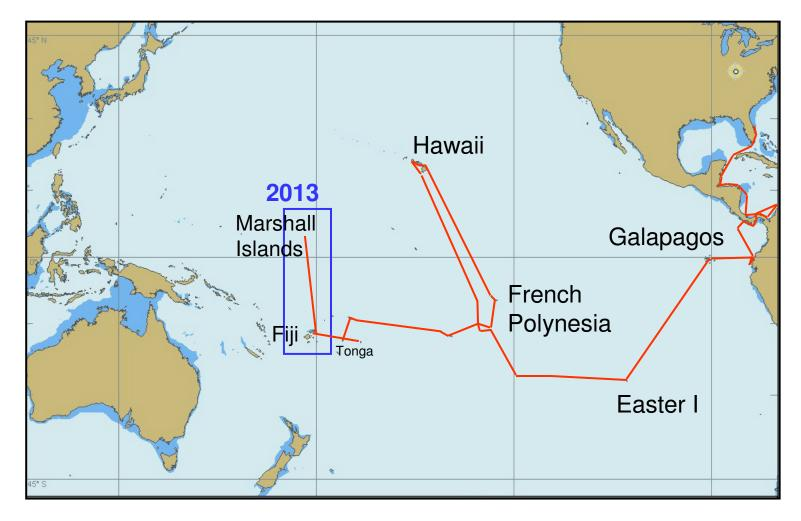
Proud Member of



Seven Seas Cruising Association

www.ssca.org

2007-2013 Overview




Our boat, our home Soggy Paws - CSY 44 (1981)

Soggy Pows "

Back to Fiji... Cyclone Season Starts Early

- Cyclone Evan Dec 20
- Largest cyclone ever to hit Fiji
- We were on our way back to Soggy Paws
- Stuck in LA for 3 days as Evan passed over Fiji

Satellite Picture Dec 15

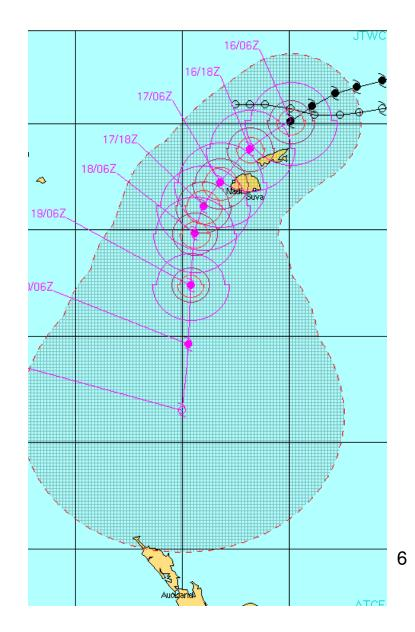


Cyclone Evan Recap

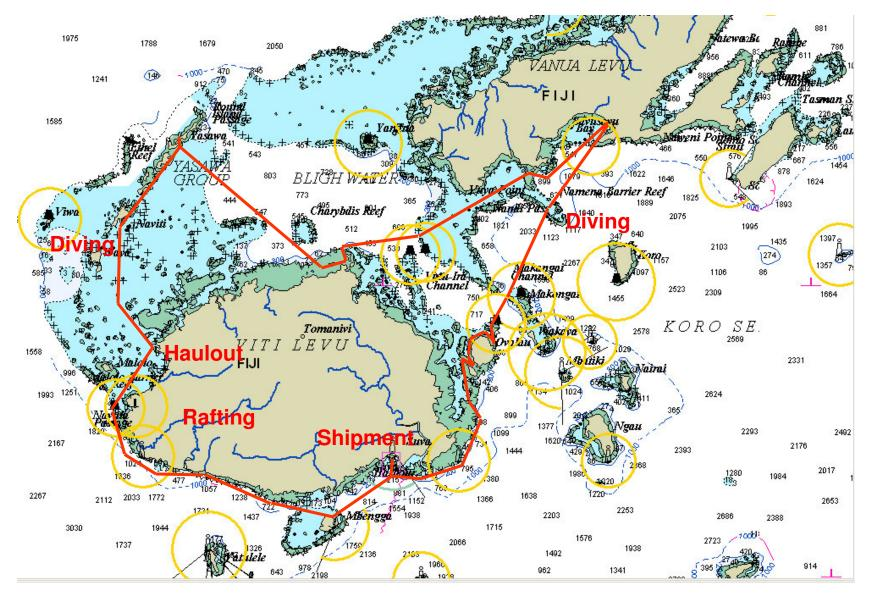
- Missed Savusavu (us) by 100 miles
- Protected harbor
- 2 boats dragged moorings
- No major damage


Elsewhere

- Boats bashed up in tight marina
- 3 boats sunk at floating docks
- Lots of damage on land
 - Flimsy houses
 - Rain/mud slides
- Rest of Season easy




Our January Round Fiji Cruise






Huge Coral Formations

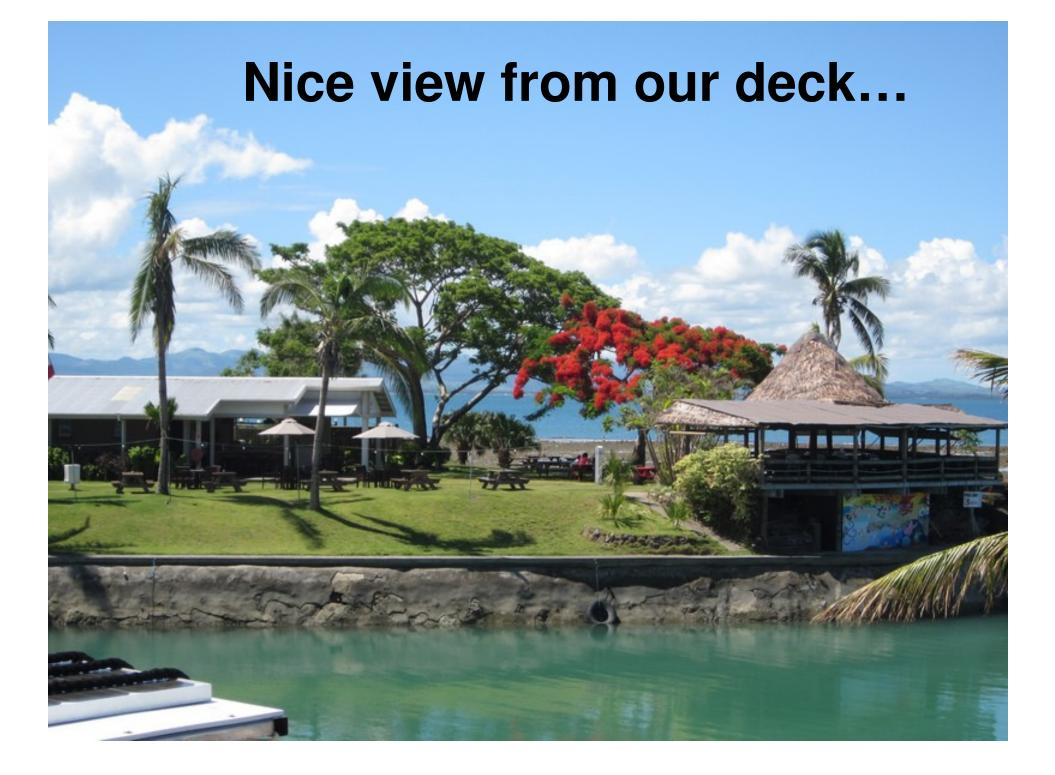












A Day Off... Whitewater Rafting in Inland Fiji



Back to Savusavu...



February / March Maintenance & Upgrades

New Arch Shipped From U.S.





3 Weeks to Finish!



Removable Bowsprit for Light Air Sail

A Vacation from our Vacation Liveaboard Dive Trip

- One Week Trip
- Half-price summer rates
- ¹/₂ Sightseeing
- ¹/₂ Diving



Hiking Taveuni Island Waterfalls


Worst weather we had all summer



Didn't slow us down much...

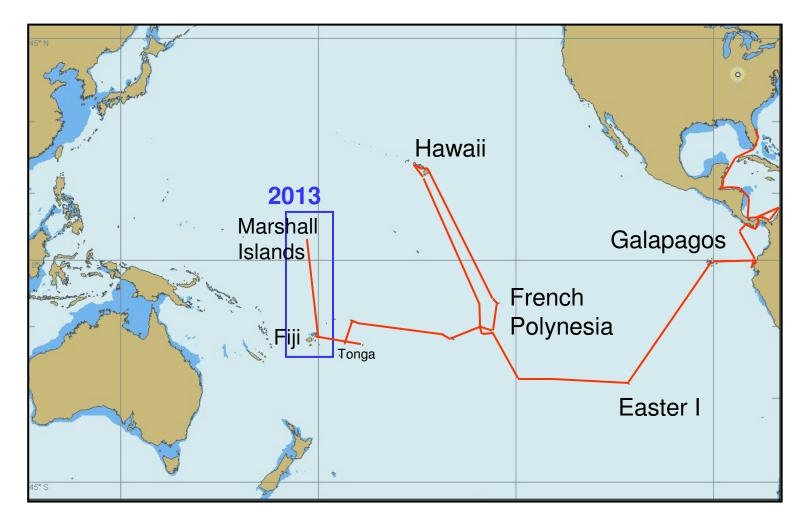






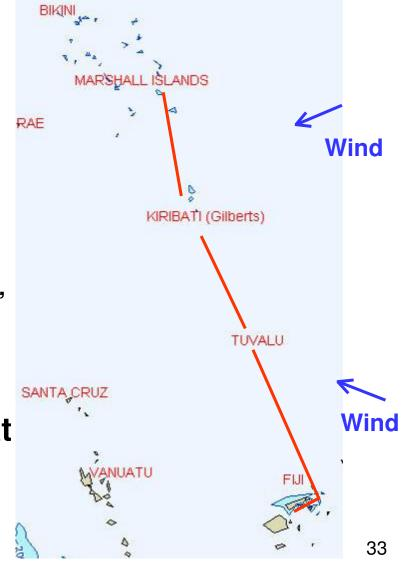


April: Marshall Islands or Bust!



Fiji to the Marshall Islands

- 1,700 Miles
- 20 Days
- 2 Stops
 - Funafuti, Tuvalu (4 days)
 - Tarawa, Kiribati (3 days)
- Mostly Light Wind Sailing
 - Except "Mother of All Squalls"
- Arrived Majuro on May 10 (right on schedule)
- Only one other cruising boat during the whole trip



Marshall Islands Overview

- Japanese 1915 1945
 - Heavy investment in infrastructure
- Major U.S. Bombing Campaign 1943/44
- U.S. Trust Territory
 1945-1986
- Site of Atomic Bomb Testing 1946-50
 - Bikini Atoll
 - Eneweitok Atoll



Marshall Islands Today

- 70,000 people (30,000 in Majuro)
- Site of US Missile Testing (Kwajalein)
- Language: Marshallese (some English)
- Land area: 70 sq miles
 - 24 Atolls, 1,156 Islands/islets
 - Highest point of land: 30 meters
 - Water area: 600mi x 200mi
- Brevard County Comparison
 - 1,015 sq miles
 - 550,000 population

Marshall Islands Today

- Primary industries:
 - US & Foreign Aid Handicrafts
 - Tuna Fishing
 - Copra (Coconut Oil) 40% unemployment
- Tourism

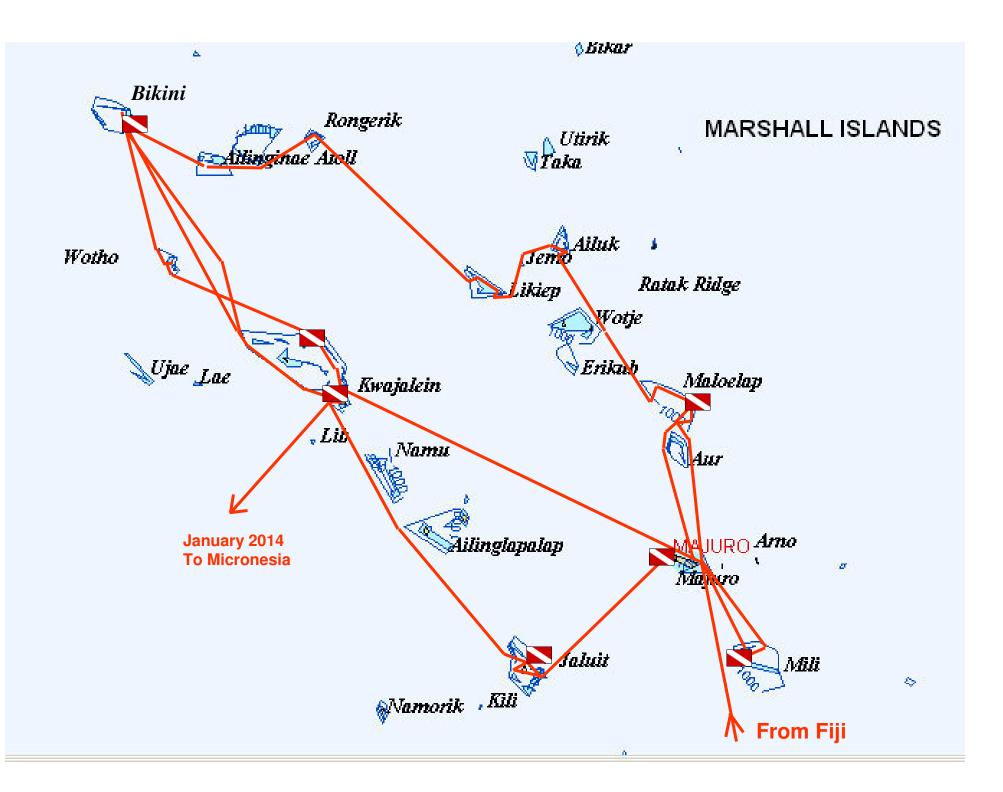


Marshall Islands Today

- Terrible Transportation Infrastructure
 - 50-100 miles between atolls
 - 600 miles end-to-end
 - National Airline Has 1 Airplane, (sometime working)
 - Few inter-island boats working
 - Islanders "stuck" for months
- Constitutional Government
 - "In free association with the United States"
 - Heavily influenced by "chief" system
 - Inherited titles, land, influence
 - Ongoing dispute with U.S. over Nuclear testing legacies


Cruising the Marshall Islands

- Dive, dive, dive...
- World War II relics
 - Japanese Installations
 - Downed airplanes
 - Sunken ships
 - Big guns
- Bikini Atoll Shipwrecks



What is an "Atoll"?

- Ring-shaped coral reef
- Formed by volcanoes that sink





Majuro, Capital City

- Customs/Immigration
- 2-3 U.S.-style supermarkets
- Internet
- Cell Phones
- Restaurants

- U.S. Post Office
- International airport
- Good cruising community
 - VHF Net
 - "Yachties Night Out"
 - Other group activities



Sunken Trawler (part of mooring field)


Majuro Diving


Grumman F6F-3 Hellcat



Sherry on tail of Nose-down F6F "Hellcat" At 90 feet

Beechcraft Twin Bonanza







Coca Cola Heaven

Kwajalein Atoll

- 250 Miles from Majuro
- World's largest atoll
- Japanese base in World War II
- Taken over by U.S. in 1944
- Now home of "Ronald Reagan Ballistic Missile Defense Test Site"
- 2nd Largest Marshallese Population
- Restricted access to bases
- Rest of atoll is wide open for cruising

Kwaj Base

- A cross between Key West and KSC
- US Army Base
 - ~ 20 Army personnel
 - ~ 2,000 contractors
- Everyone lives in "quarters"
- No privately-owned cars
- "Sponsorship" required to visit









Diving In Kwajalein

Asakazi Maru (Japanese)







Prinz Eugen

- Famous German WWII Battleship
- Survived Bikini Able and Baker Test
- Radioactive--Towed to Kwajalein
- Sunk from neglect Dec 1946
- Great dive site!

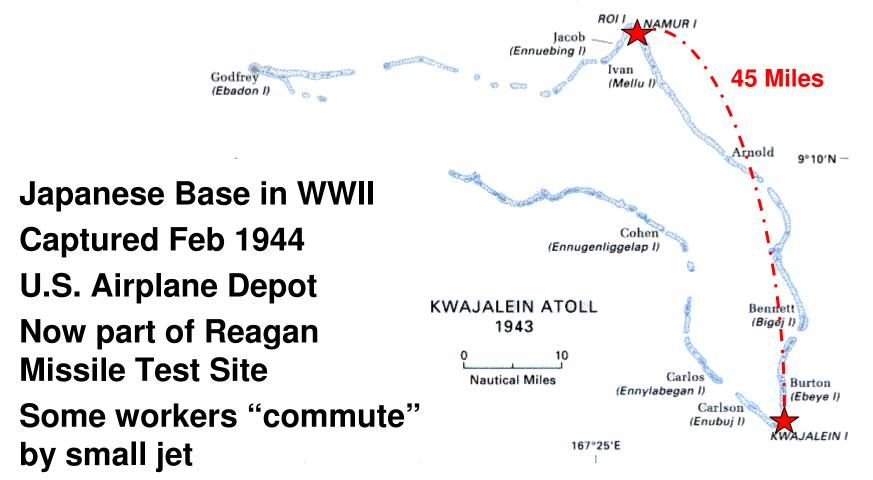




My, What Big Guns You Have!



Roi-Namur (Kwajalein)



Site of the "Airplane Graveyard"



Roi Radar Installation






Diving the Airplane Graveyard

Japanese A6M "Zero"

Mitsubishi A6M Zero/Zeke




Dauntless SBD Dive Bomber



Douglas TBD Devastator





B-25 Bomber



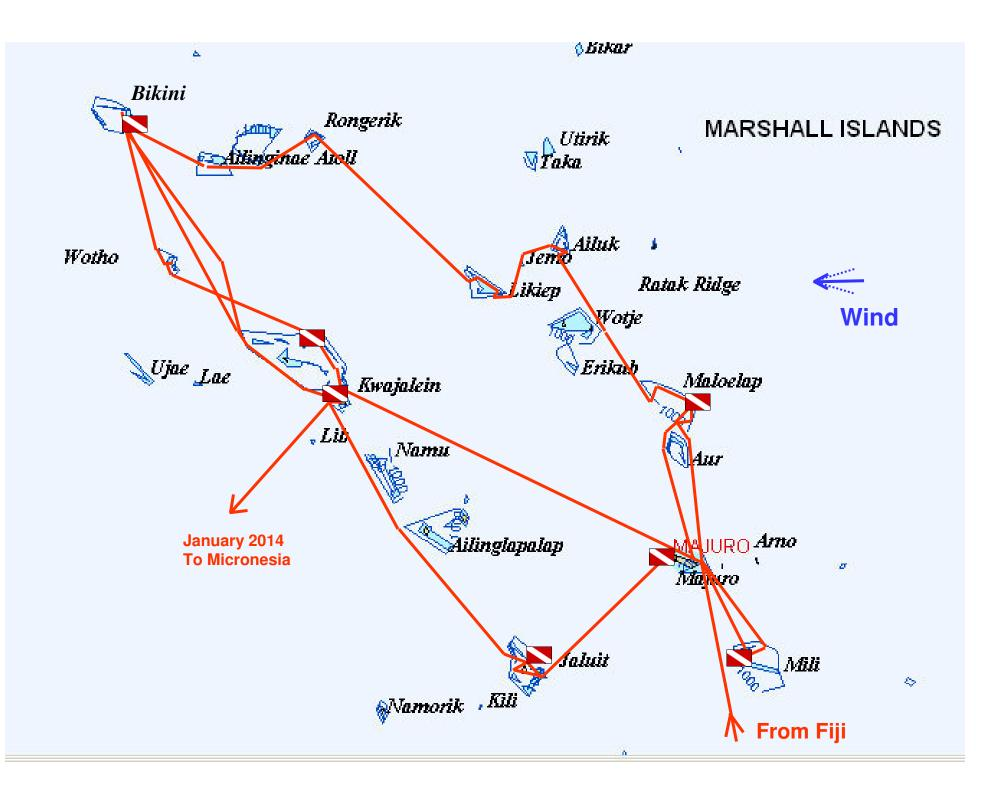
North American B-25 Mitchell



Japanese Ship Eiko Maru #2







Bikini Atoll

- Site of Nuclear Bomb Testing, 1946-58
- 23 Nuclear devices detonated in lagoon
- 167 Original residents relocated
- Operation Crossroads (first tests)
 - –242 Ships and 42,000 U.S. personnel in Bikini for test prep
 - -95 Ships moored in Bikini for tests
 - –11 Ships sunk as a result of testing & still there today



Bikinians Try to Return

- Bikini Declared "safe" in 1968
- Bikinians returned in 1970
- Mid-70's... significant nuclear contamination from locally-grown food
- Bikinians evacuated again in 1978
- Safe for "occasional visitors" but not full-time residents
 - Must bring own food and water supply

Dive "Resort" Established

- Intended to provide income for Bikinians
- U.S. Navy & Park Service Survey
 - Locating and mapping the wrecks
- Construction of "dive resort"
 - Airport
 - Hotel and support facilities
 - Piers & other infrastructure
- Resort first opened 2001
- Netted \$500,000 in first year
- Successful until Air Marshall Islands failed in 2007

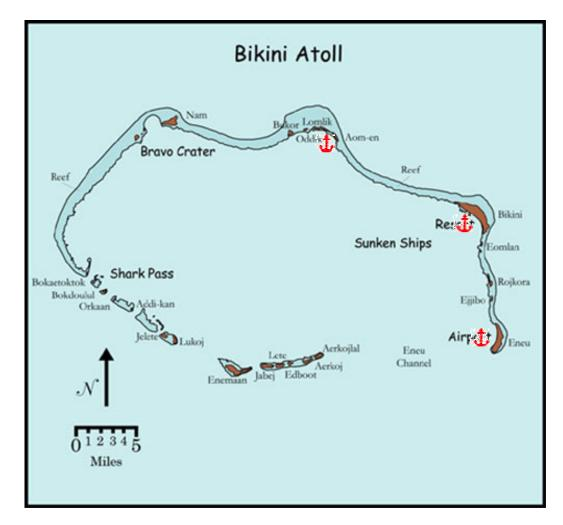
Bikini Atoll Today

- Hotel/Dive operation established in 2000

 Closed down in 2007 due to economy & logistics
- Only 3-4 caretakers on Bikini Island
- No air service, infrequent supply boats
- Liveaboard dive boat visits May-October
 - 12 day trips from Kwaj / \$6,000pp
- Wide open for cruisers
 - Only restriction: No wreck diving! (\$\$\$)

Cruising Bikini

- 170 miles from Roi
- Check-in with caretaker on Bikini
- Easy nav in lagoon
- Great diving on coral heads
- Deserted beaches
- Fun exploring deserted facilities ashore











BPD BIKINI REPAIR SHOP WE CAN FIX EVERYTHING EXCEPT BROKEN & HEART

Exploring Old Nuclear Test Bunkers





Diving in the Lagoon







Lobstering on the Reef



M/V Windward Finally Arrives (the dive boat)




Not much to look at, but fully equipped for deep wreck diving

Recompression Chamber

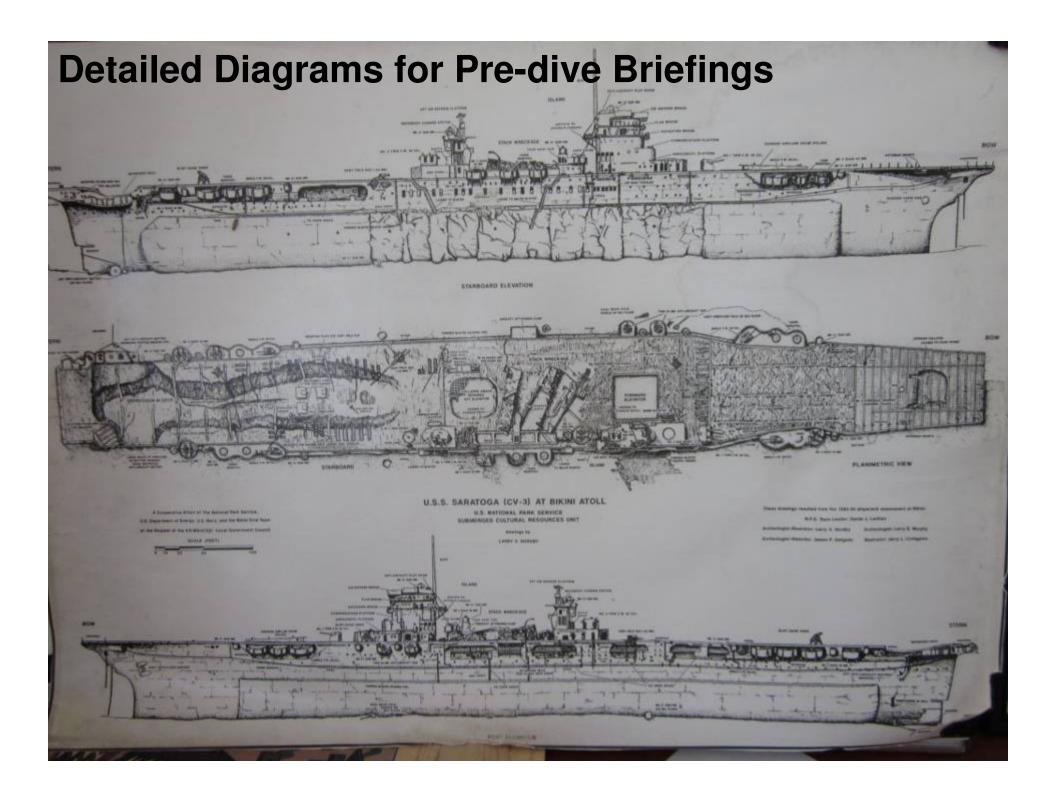
Ser.

INNER LOCK


BIBS 0"SUPPLY



Onboard Tri-mix Tank Fills & Rebreather Support



These Guys are Serious Divers!



Diving the USS Saratoga (CV-3)





Commissioned in 1928


Playing on the Bow of the Saratoga

On the Bridge

The Helm Station







A "Helldiver" still in the Hangar Deck

The Helldiver's Instrument Panel

Curtis SB2C Helldiver




From the Dive Locker

Still leaking oil after all these years...

Japanese Battleship Nagato

The Nagato's Propellers (100' deep)



Size Perspective: Sherry Sitting on the Propeller Hub


Touring Japanese Installations in the Marshall Islands


Jaluit Atoll – Radio & Generator Facility















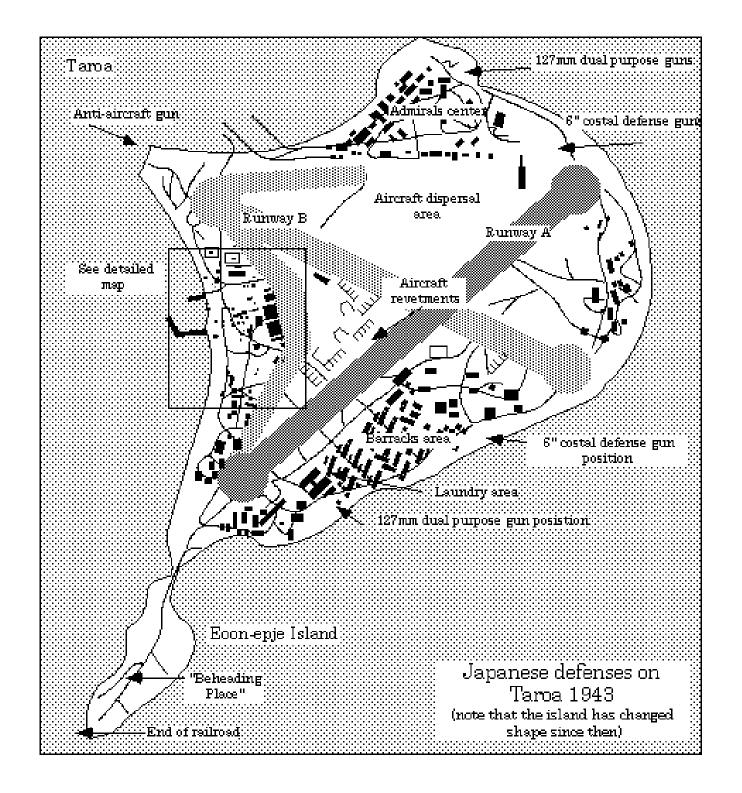
























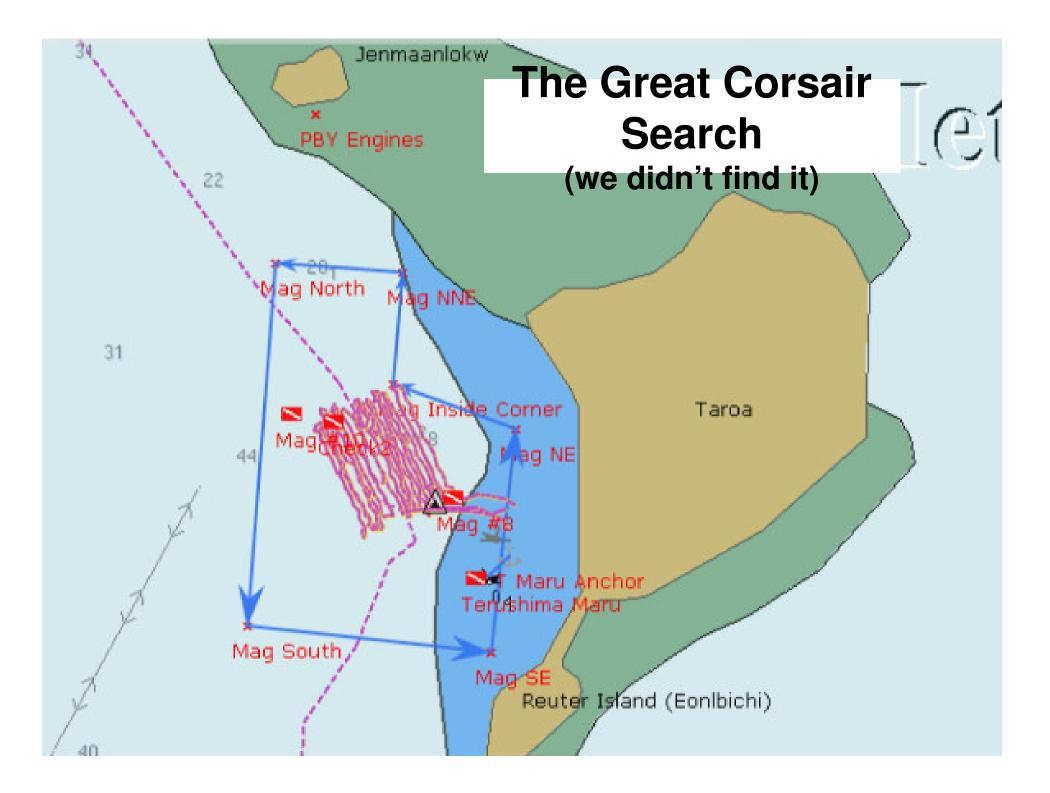
Unexploded Ordinance





Ship Sunk at Anchor Japanese Ship Toroshemia Maru






Vought F4U Corsair





Japanese "Mavis" Flying Boat


Underwater WW2 Artifacts

Two Sunk at Anchor by American Bombing in Jaluit Atoll










American TBD Devastator



Douglas TBD Devastator

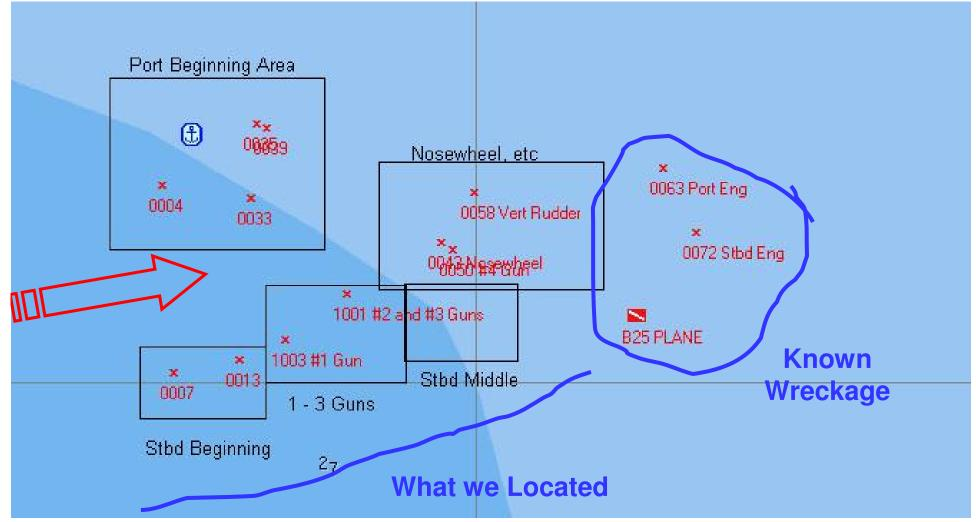


B-25 Bomber Mili Atoll


North American B-25 Mitchell





Our Site Map














We did more than just wreck-diving...

Gorgeous Beaches – Rongerik Atoll



Sailing Canoe Wreckage on an uninhabited atoll

Sherry Checking a Radio in Wotho

Sunday School in Ailuk




Church Service in Marshallese A . A. A.

Marshallese Sailing Canoes



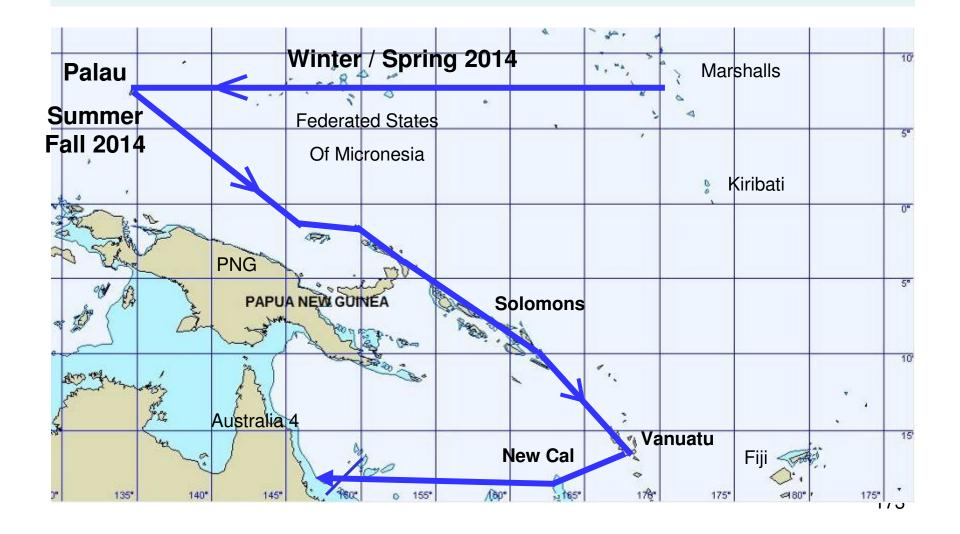
The Biggest Store on Likiep Atoll





What's Next??

Marshall Islands to Australia via Micronesia ... Maybe also via Philippines, Indonesia & Malaysia



More here...

http://svsoggypaws.com

http://svsoggypaws.blogspot.com



