## To Find Out

- Slide 31 surrender of some survivors in Nov 44 or of LT Yamaguchi's 31 in Apr 1947?
- Slide 86 food and/or ammo cans?
- Slides 88-90 carriers of what?
- Slide 79 6"/150mm rounds?
- Slide 94 valley ID?
- Slide 115 unknown clipboard piece?
- Slide 124 F4U or F6F cockpit canopy?

# Exploring WWII Relics of Palau and Peleliu

Dave & Sherry McCampbell www.SVSoggypaws.com/Presentations

Update 6-3-15

## Introduction

- Started w/ slow cruising circumnavigation.
- Fathers both career Naval aviators.
- Interest in Scuba diving, shipwrecks and aviation.
- More remote N rather than S Pacific route to PI.
- Start of Tom's book coincided w/ start of our trip N
- Our arrival in Majuro, RMI same date, 10 May, as Dave's Dad's arrival in Majuro 69 years earlier.
- Got better and better as we went along.
- Total of almost 2 years exploring S Micronesia, RMI, FSM to Palau.

- Pics of Sams & dive boats & harbor
- Pics u/w-Jake, Iro, Zero
- Rock island pics
- German light house

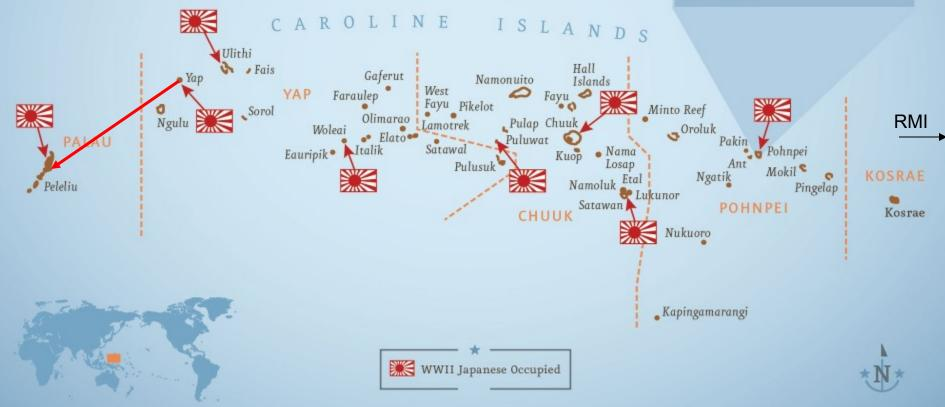
Sherry sez: where are we and what the heck is this?



#### Soggy Paws Trip Through Southern Micronesia, RMI to Palau, Jan-May 2014



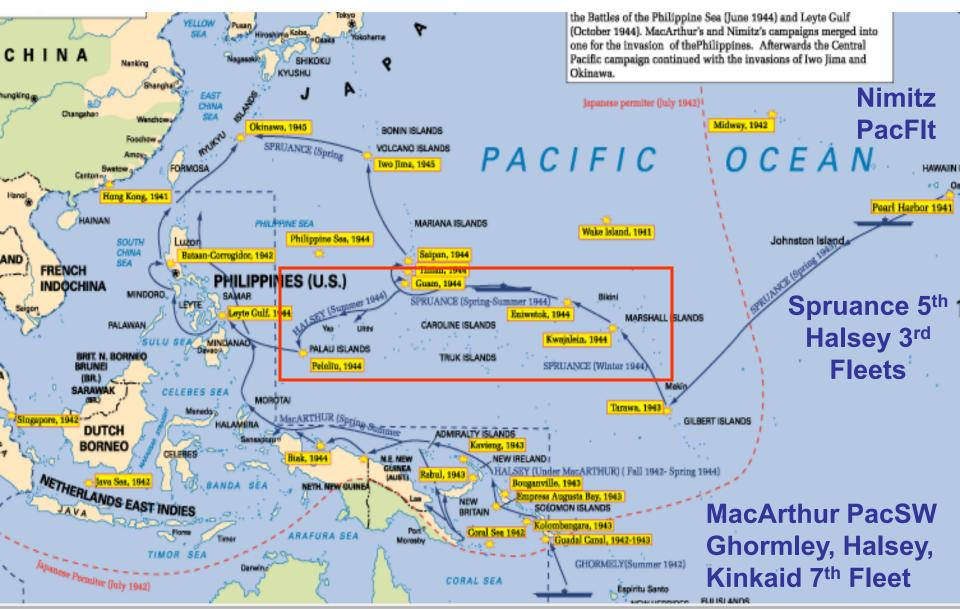
POHNPEI



# Short Palau/Peleliu History

- 2500 BC- populated by Philippine migrants
- 1522- Magellan first European to sight Palau
- 16-1800s- Spanish influence in East Indies
- 1899-1914- bought from Spain by Germany
- 1914-1944- Japanese 'mandated' occupation
- 1941-1944- Koror headquarters, Peleliu airbase
- 1944 Sep- Nov- US landing/battle for Peleliu
- 1947-1981- US Trust Territories of Pacific
- 1981- Republic of Palau independence
- 1994- Compact of Free Association with US

## World War II Pacific Theater 1941-45 Fleet Tracks/Major Assaults





## **Republic of Palau**

Peleliu Air Base

#### Koror IJN Headquarters

Image Landsat Data SIO, NOAA, U.S. Navy, NGA, GEBCO

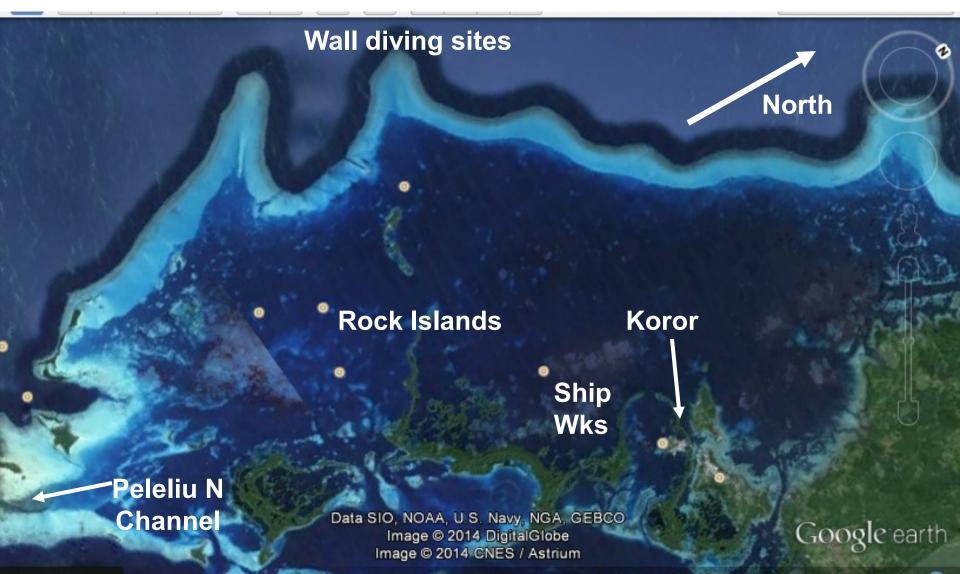


Google earth

7° 20.281' N 134° 26.579' E elev 16 ft eye alt 67.45 mi 🔘

Tour Guide

# South Palau & Rock Islands



☆ Tour Guide

7° 10.150' N 134° 10.822' E elev -2417 ft eye alt 28.08 mi 🔘

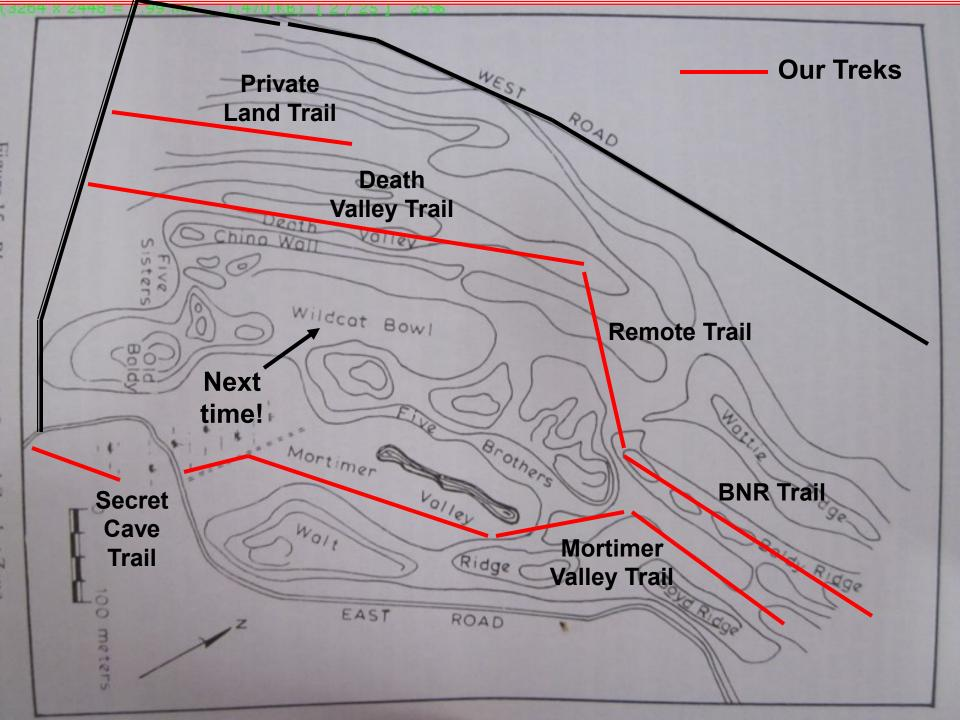


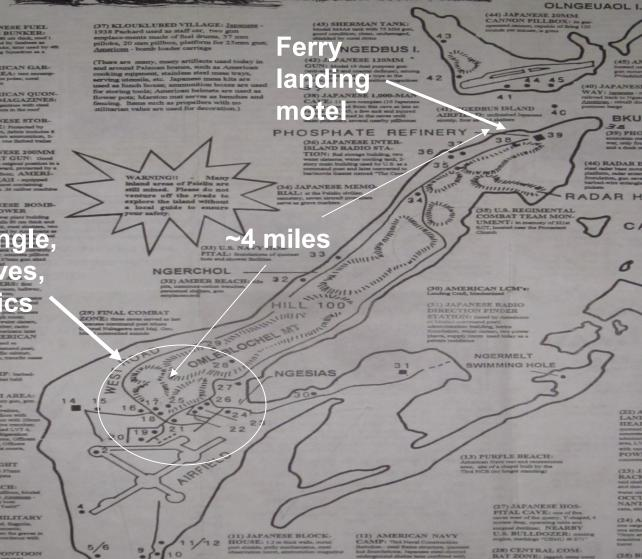
The famous Japanese Gun Cave outside Koror harbor

Massive Japanese 150mm Shore Gun on trail to German Lighthouse

## Peleliu







(45) AMERICAN LVT 4: located near the runway, three mach gun mounts, nicknamed "Miss

(40) JAPANESE CAUSE-WAY: Japanese - narrow gauge railroad track to Ngmebus faland; <u>Ammioar</u> - rebuilt dock, portoon un BKUL NGERBEKALL PT.

> 38 (39) PHOSPHATE PLANT: sconomic mainstay of Pelelin before th war, only foundations, loading pistform

(46) RADAR HILL: Incomeso steel rader base mounted on stone platform, radar entering debrie, radar ve

0

8

RADAR HILL CARLSON I.

(23) JAPANESE BAR-RACKS COMPLEX: 8 with and theoremotion for better and theoremotion for better water uisterna; AMERICAN OCCUPATION REM-

(25) BLOODY NOSE RIDGE MONUMENT: Erroted by the 323rd Regiment of decorated with helevets, mess kits

(26) JAPANESE AIRBASE ENTRANCE: conterets gate posts; quested but foundations; U.S. QUARTER-MASTER SUPPLY DE-POT: fast drum platform

(10) AMERICAN SEABEE CAMP: Carrier Aircraft Service Unit (CASL) 49

(9) JAPANESE 127MM GUN EMPLACEMENTS:

(W) SCARLET BEACH:

Map Adapted from <u>Pelellu Revisited;</u> <u>Micronesian Archaeological Survey</u> <u>Report Number 24</u>, December 1988, prepared by by D. Colt Denfald.

(12) AMERICAN NAVY CAMP: 73rd Naval Construction Battalion - steel frame structure, quori hut foundations, Japanese steel-doors underground shallbre inter outfitted with

year in jail.

to

A


A

BAT ZONE: jagged, steep cos **去去去去去去去去去** NOTICE: It is against Palau law to remove any war relics from the island, punishable by a maximum fine of \$15,000.00 and up to one

IDENTIFY CONTRACTORS IN THE ADDRESS IN THE ADDRESS IN THE ADDRESS IN THE ADDRESS ADDRE

(22) AMERICAN IS-LAND COMMAND

NGEBAD I.



**去去去去去去去** BATTLE FOR PELELIU SEPTEMBER 15 - NOVEMBER 27. 1944

A

(14) JAPANESE FUEL STORAGE BUNKER: Concerns walls 80 cm thick, roof 1 meter thick; used by Senbeen as office and barracks, later used by 4th

(15) AMERICAN GAR-RISON AREA: tent most ment; clothes line poles; coral faceools platform

(16) AMERICAN OUON SET HUT MAGAZINES: ammunition magazines with steal decres and siz vents in the roof

(17) JAPANESE STOR-AGE CAVE: Protected by heavy steel doors, debris includes I cassions for 75mm ammunition, 2-wheeled trailers, one flatbed trailers

(18) JAPANESE 200MM (18) JAPANESE 200MIM ANTI-BOAT GUN: Good condition and in original position in a saves facing sattwark, protected by a machine gun pilbox. AMERI-CAN LVY (A)1 - equipped with high task news containing 37mm gun of a 30 collber machine

(19) JAPANESE BOMB-PROOF POWER PLANT: Power plans building with comparing walks 80 cm thick and

Jungle,

caves relics

their fage AMERICAN SHOP AREA: used a

(21) POW CAMP: but wire finnes englowers that held inpanase princeters

(I) WHITE BEACH AREA: ang - pillbox with 37mm gun, gun 75 mm gun, fael dram sement, two flat bed trailers,

(2) JAPANESE LIGHT TANK: smed with one 37mm

(J) ORANGE BEACH: Advances - 20mm courses pilloco, 44 37m gan, simmli dump, Agner steel portform piers, rotting breat

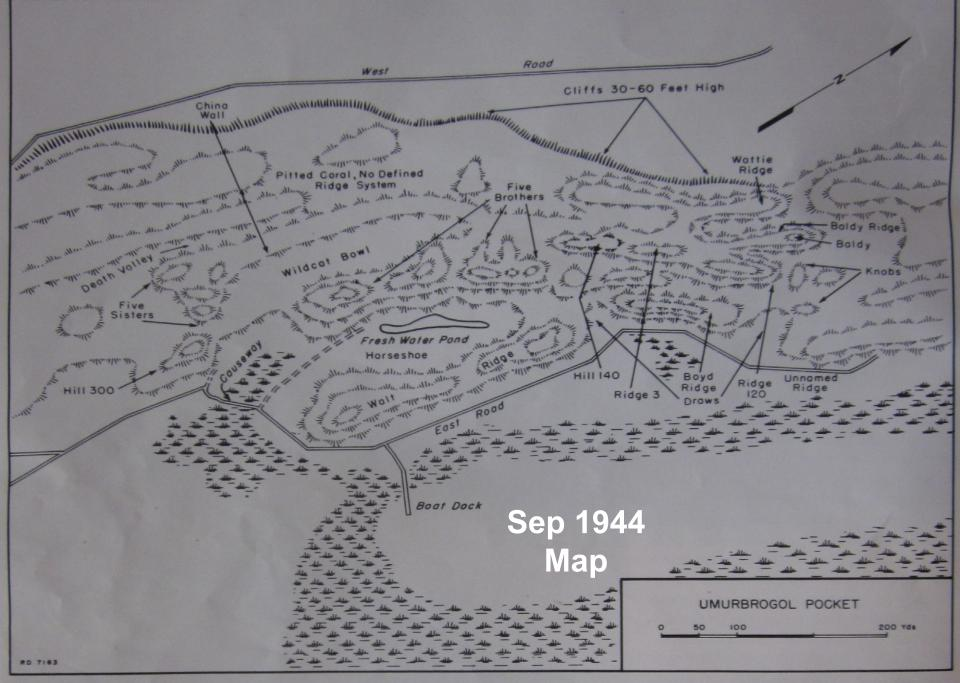
(4) AMERICAN MILITARY CEMETERY: shaped, flagpeda, two nower-like stores memory means from the graves in 1947 and transfirmed in accordance with

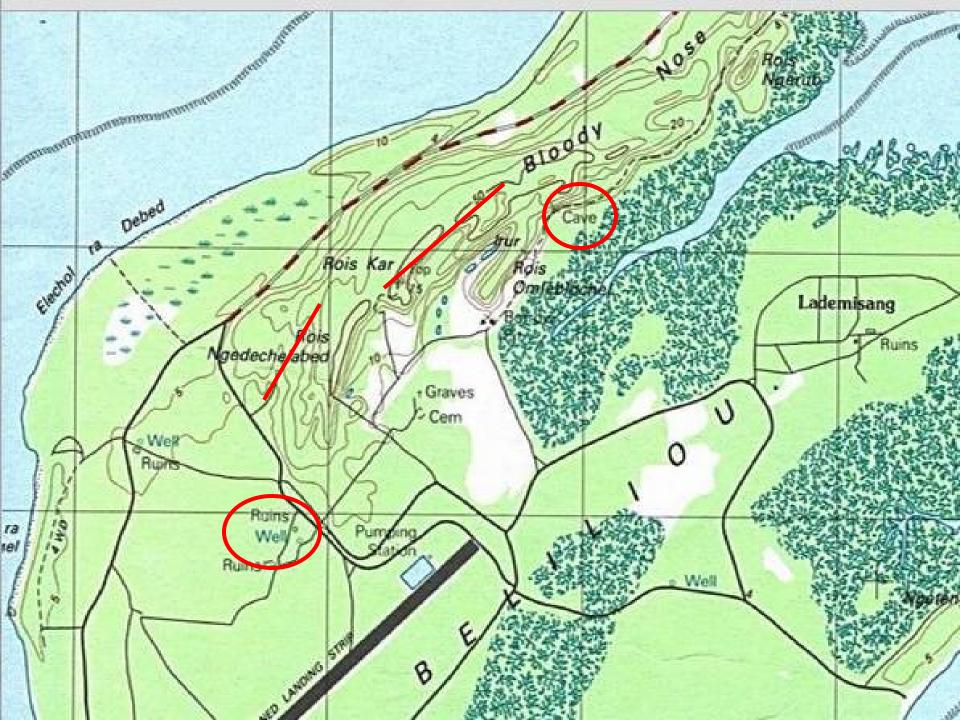
(5) AMERICAN PONTOON BARGE PROPULSION UNITS AND DUMP

(6) AMERICAN FUEL

(7) JAPANESE CAVE: mass

2







## UNELCOME TO PELELIU ペリューへようこそ PLEASE COME AGAIN またっよこしくてごさい

North Ferry Dock Peleliu Ocean View Motel

11

Intrepid explorers -Dave, Phillip, Kevin

5

### First day road tour

State of Peleliu A U.S. National Historic Landmark

Bloody Nose Ridge Monuments → Museum → 81st U.S. Army Monument → Japanese War Memorial →



#### 1000 Man Hospital Cave entrance



Japanese, flag shoe sole, broken bottles inside 1000 Man Cave

2 Stant

Sherry face to face with 500 lb bomb inside 1000 Man cave

Japanese beer bottles, mess kit, plate and shoe sole inside 1000 Man cave November 1944 during the Japanese military but annihilated here

cluding Second I ieutechi did not believe that ded, until at last they the U.S. Army on the 47. They consisted of vy men and 4 civilian

half years, all of them rilla fighting, hiding cave.

m here towards the sea.

Plaque commemorating final surrender of Lt Yamaguchi and 31 Japanese on 21 April 1947 after living in cave for 2-1/2 years beyond war's end

Final Japanese survivors surrender in Apr 1947, 1300 US killed, 13,000 Japanese killed and only 400 survivors

Japanese Air Headquarters building

Bomb hole in Air Headquarters building

Air Headquarters building bomb hole, massive concrete and rebar construction

Bomb proof Power Plant building nearby

Extensive two story Command and Headquarters building

Command building from inside a US Quonset hut

Japanese Fuel Storage bunker, US Medical Aid Station after battle in 1944

Peleliu Museum today



**Famous** WWII painting of **Peleliu by Tom Lea 'The** Thousand Yard Stare' On the landing beach at Peleliu, Sep 1944

Japanese Long Lance torpedo at Peleliu Museum, missing props & explosives

US amphibious LVT, note US white stars on 37mm turret and aft end of tank Japanese 3 man Type 95 Ha Go light tank, w/ 37 & 7.7 mm guns

-0

Japanese Type 95 Ha Go tank w/ missing turret & guns

US LVTs: one cargo/troop, one w/ 37 mm & 50 cal guns, aluminum aircraft fuel drop tanks

US Seabee construction International Harvester G-101 bulldozer, missing engine, marked 'CBMU 49'

Old Japanese airfield, now infrequent use F4U Corsair dropping Napalm on Peleliu ridges, landing gear down due to proximity of landing field

Japanese A6M Zero wreckage near South Dock

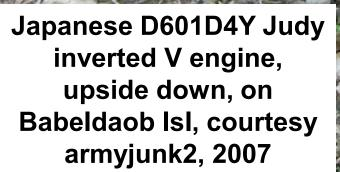
Japanese A6M Zero wreckage near South Dock

US F4U Corsair wreckage, looking aft at wing root and fuselage, near South Dock F6F Hellcat engine cowling among other plane wreckage at South Dock

Cleared Ground bunkers for explosives awaiting detonation

MESTRACTUR ANEAA KEEP WUT

Large 18 cylinder F4U Corsair engines near shore line just north of Ocean View motel



WWII landing beaches, now deserted

Motor launch wreckage at South Dock, reputed to be 'MacArthur's Barge'

Japanese 200mm anti boat gun emplacement in large cave Japanese 200mm anti boat gun emplacement in large cave US First Marine Division Monument

IN MEMORY OF THE MARINES HO G WE THEIR LIVES IN THE SEIZUR) OF PELETIC AND NGESEBUS ISLAND TROM THE JAPANESE DURING THE PERIOD ISPU SEPTEMBER, THROUGH 15/21 OCTOBER 19-11

MARINE CORPS

Famous pic of US Marines advancing into Wildcat Bowl on Peleliu Sep 1944

Inaccessible and unexplored Wildcat Bowl now

## Private Land Trail

US M4 Sherman tank upset by IED land mine in jungle



Sherman tank memorial plaque

## IN MEMORY

T/4 OTTO HESSELBARTH CPL. MICHAEL VALENTINO PFC. GEORGE LOPES PFC. HOWARD DAHMS

Men of the 1st Platoon Co. A 710 TK died here 18 Oct. 1944 after hitting a land mine. Having saved two navy airmen, the tank, upon returning to fire into the Jap held caves, was hit.

Capt. H. W. Jones 1st Marine Div. was also killed. E ected by Veterans of the 710 Tank B N

Decicated 18 Oct. 1997

Collection of US and Japanese canteens in private quonset

## **US** aluminum

Japanese aluminum **US** steel

US F4U aircraft cockpit canopy and ammo box inside private quonset

Aircraft parts dump on private land

Tail rudder section from F4U on private land

Dave and US F4U wing on private land, note white US insignia

F4U Corsair parts, cockpit canopy, ammo box, wing, courtesy armyjunk2, 2007

## Bloody Nose Ridge Trail

Trail cleared to 6" depth inside red & white stakes



#### BATTLE OF PELELIU JUNGLE TRAIL

## Please stay within the markers, as the area outside has not been cleared of Explosive Remnants of War.

For your safety please walk within the white markers.

- This trail was cleared of Explosive Remnants of War (ERW) in three phases, with funding provided by the New Zealand Government for phase I & II, and AusAID for phase III.
- The trail was cleared by Cleared Ground Demining, a not-for-profit ERW clearance organisation from the United Kingdom, utilising its local team from Peleliu.
- During the clearance of this trail 4,822 items of Explosive Remnants of War, of Japanese and USA origin, were located and removed from this 820 metre (2,665ft) trail from the surface and down to a depth of 150mm (6 inches).



TE AKA AORERE





US M1 helmet, mess kit and M1 Springfield? rifle on BNR trail

US M1 battle helmet on BNR trail, note bullet hole & vertical stress cracking

Broken rifle barrel and trigger on BNR Trail

A pile of Japanese Model 89 50mm HE knee mortar rounds on BNR Trail, fuses & HE missing

Kevin & Phillip look at Japanese Model 89 mortar rounds and 50 cal belt on BNR Trail

Tail end of a US 60mm M49A2 HE mortar round on BNR Trail



US M2 flamethrower nitrogen pressurizing gas bottle on BNR Trail

Collection of US M2 flamethrower gas bottles, pickax heads and field phone ringer on BNR trail

### Remote Trail

US M1 battle helmet, in jungle on Remote Trail

Japanese Type 92 battle helmet found at remote jungle site US Mk 2 'Pineapple' hand grenade, beside Remote Trail, missing safety clip, pin and lever Stockpile of poss Japanese ammo canisters and food cans? in cave off Remote Trail

Japanese Type 93 anti personnel land mine in cave along Remote Trail I just saw this photo at <<u>http://ww2db.com/photo.php?list=sp&sp=dt&dt=19440915</u> It was taken 15th September 1944 on the beach at Peleliu. The Caption was: "Lieutenant Colonel R. G. Balance of US 1st Marine Division at shore party command post, Peleliu, Palau Islands, Sep 1944. Note triple carriers left center & foreground.

What are these?

US triple carriers of what? along Remote Trail

US triple carriers of what? outside Remote Trail cave

USMC 5 gal fuel container on Remote Trail Kevin inspecting unexploded 6" ? armor piercing rounds inside remote cave

#### Death Valley


Massive Japanese Storage Cave entrance at start of Death Valley

Marine throwing hand grenade while others cover in Death Valley ? Sep 1944

#### Japanese Horse Drawn Caisson and Limber for 75mm gun ammo



Wooden spoke 2 wheeled ammo caissons and limbers in Japanese Storage Cave



2 wheel wooden spoke caissons, bunk, tray & misc supplies in Storage Cave

Japanese fire pit looking into DV from jungle ridge

Unrecovered Japanese bones inside cave off DV

Japanese pickaxes, shoe soles, ink bottles, gas mask, bones & vertebrae in cave off Death Valley

# Mother of All Caves

Huge natural cave off Death Valley Mother of All Caves entrance, multiple deep tunnels and rooms, thousands of bats

Kevin and Phillip inspecting teapot and flamethrower gas bottle at entrance to MoA Caves Japanese tea pots at rear entrance of MoA Caves Japanese 7.7mm machine gun tripods, beer bottles, fuel barrels deep inside MoA Caves Close view of Japanese 7.7mm machine gun tripods and beer bottles in MoA Caves

Japanese food bowl with two spoons in MoA Caves

#### Japanese Early Type 41 75mm Mountain Gun

Licensed-built copy of 1908 German Krupp M.08 MG, 13 man gun team

Phillip and Japanese Type 41 75 mm Mountain Gun deep in MoA Caves . 161

Japanese Type 41 75mm Mountain Gun deep in MoA Caves Last Cave across from Storage Cave in DV, most difficult entrance descent

Stalactites inside the natural Last Cave

Japanese beer and US 1943 Coke bottles outside Last Cave

US mess tray in Last Cave

Phone hand piece, insulator, lock and fuse panel/switch board? in Last Cave



Japanese 7.7mm rounds still in clips, note bone

# Secret Cave

Kevin at entrance to Secret Cave in POW camp area Secret Cave entrance from inside, natural stalactites

7 unexploded Japanese Type 92 hand grenades, 7.7 mm rounds in Secret Cave

Collection of 7 type 92 Japanese hand grenades and 7.7 mm rifle rounds in Secret Cave

Japanese Type 92 hand grenade in Secret Cave, note intact impact primer

Japanese bones, mess kit tops, food cans in Secret Cave

Brooke's Lemon drink bottle and other US and Japanese relics in Secret Cave, poss WWII dump cave ET TRUER

US F4U/F6F? aircraft cockpit canopy and other plane parts in hollow near POW Camp and Secret Cave

# Mortimer Valley

Kevin and Philip entering Mortimer Valley US Marines advancing up Mortimer Valley Sep 1944, note rain water pools & US Sherman tanks MV cave entrance high on cliff edge, pick ax and buckets

### Japanese Type 94 37 mm Anti Tank Gun



Kevin with early Japanese Type 94 37 mm Anti Tank Gun at MV cave entrance



Japanese Model 95 gas mask & filter canister

30-480, Handbook on Japanese Military Forces; Collection: www.LoneSentry.com

US and Japanese canteens and gas mask filter canisters in MV cave

Japanese Model 95 gas mask filter canister and antifreeze liquid syringe kit for cold weather US M1 battle helmet and aircraft parts along MV trail

Unexploded shell casing with dangerous cordite still inside, in lower section of southern Japanese Hospital Cave

End of the great adventure! Heading back to Palau on the government ferry.

all de la

## More here...

#### http://svsoggypaws.com

#### http://svsoggypaws.blogspot.com





### The End

Dave & Sherry McCampbell www.SVSoggypaws.com/Presentations